Internal Hotspot Monitoring Weekly Report for 2022

JUN2022_WK02

06 June 2022 – 12 June 2022 *Malaysia & Indonesia*







- 1. 2018 P&C Related Criteria
- 2. Weekly Analysis
 - i. Comparison to 2021: All Hotspots in MY & ID
 - ii. Comparison to 2021: Hotspots within RSPO Member Concession
 - iii. Weekly trend from the last 10 weeks
- 3. Weekly Hotspot Map
 - i. Hotspot Tabulation Map
 - ii. Hotspot Persistency Map
 - iii. Hotspot Distribution by Peatlands and Landuse Map
- 4. Hotspots for JUN2022_WK02
 - i. RSPO vs. non-RSPO comparison MY & ID
 - ii. Hotspots Distribution by States/Region MY & ID
 - iii. Hotspots in RSPO members (State/Province)
- 5. ASEAN Weather Outlook

2018 P&C - Related Criteria



There is **no use of fire for pest control** unless in
exceptional
circumstances

The unit of certification does not use open fire for waste disposal.

7.3.3

The unit of certification establishes fire prevention and control measures for the areas directly managed by the unit of certification 7.11.2

7.1.3

Criteria 7.1

Criteria 7.3

Criteria 7.11

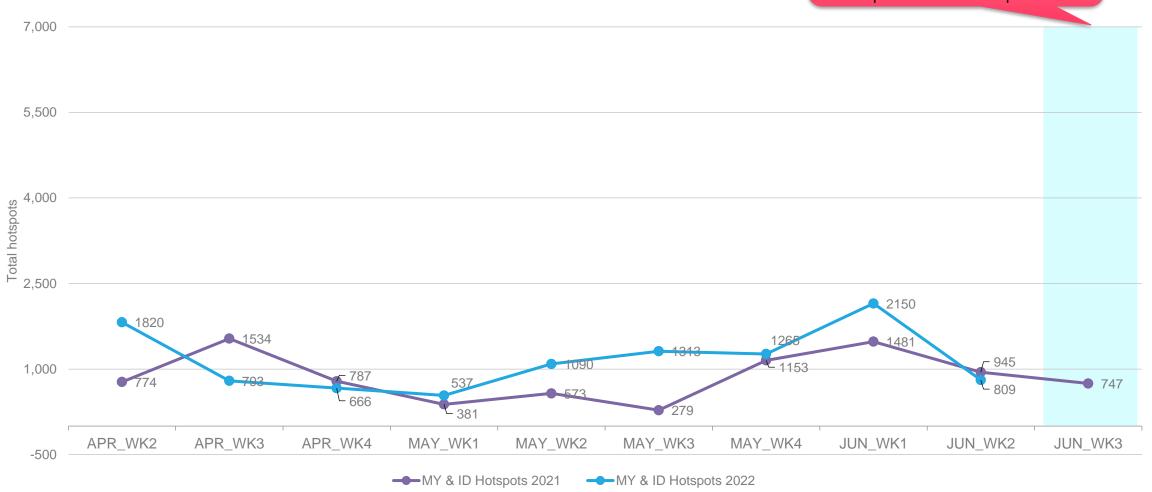


Weekly Analysis

Comparison to 2021 trend Comparison to previous 10 weeks

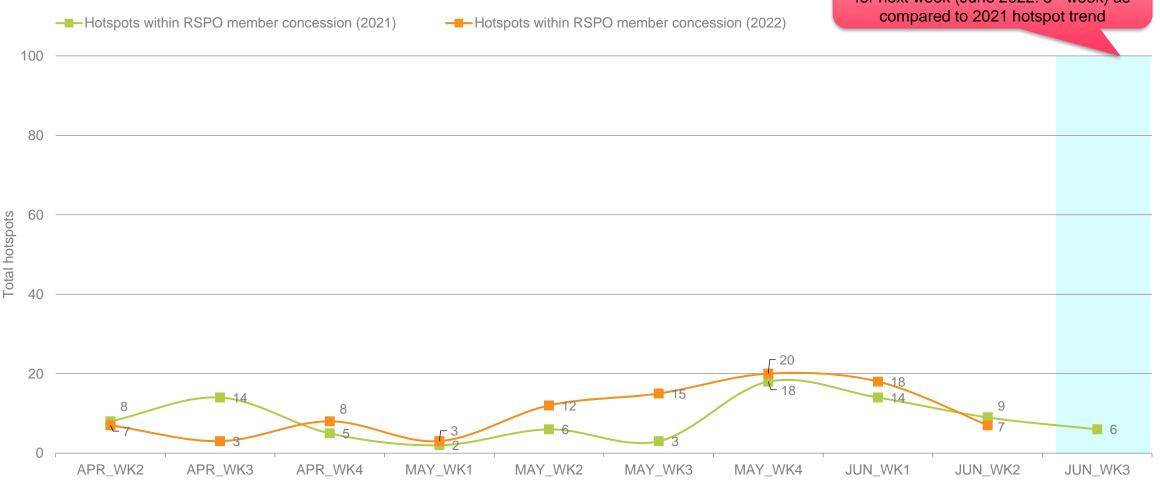
Comparison to 2021: All hotspots

The number of hotspots for next week (June 2022: 3rd week) is predicted to be **slightly lower** in the region as compared to 2021 hotspot trend



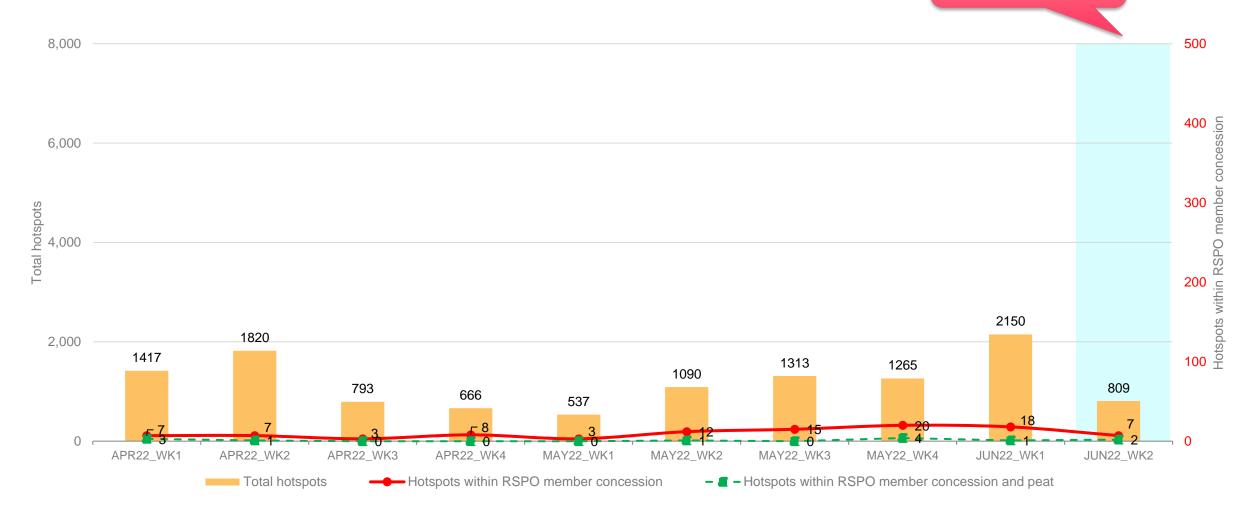
Comparison to 2021: Hotspot within RSPO Member Concession

The number of hotspots within RSPO member is expected to be **slightly lower** for next week (June 2022: 3rd week) as compared to 2021 hotspot trend



Weekly trend from last 10 weeks

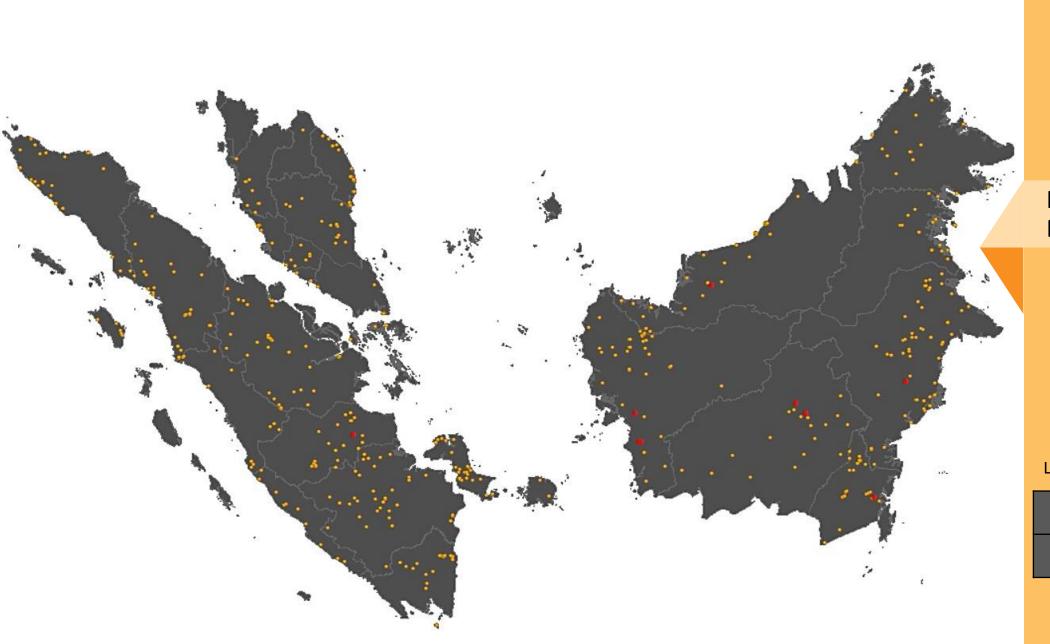
Lower in hotspot count than previous week





Weekly Hotspot Map

Malaysia & Indonesia (Sumatera & Kalimantan) Region

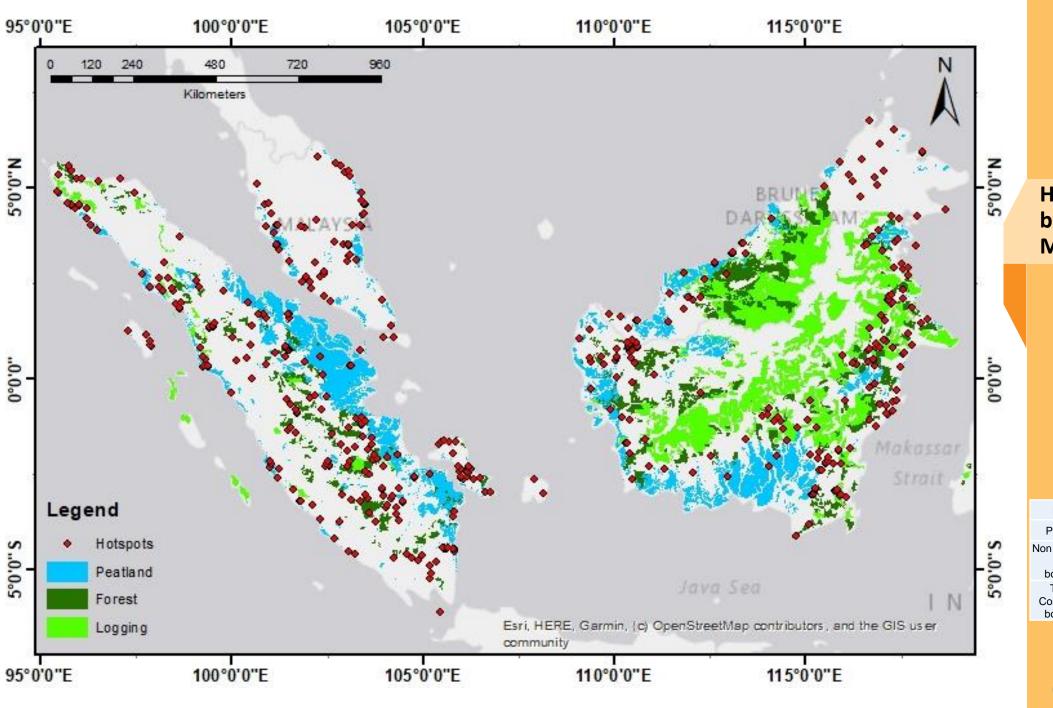




Hotspot Tabulation Map

Legend:

- Hotspot within RSPO member concession
- Hotspot detected by satellite sensor

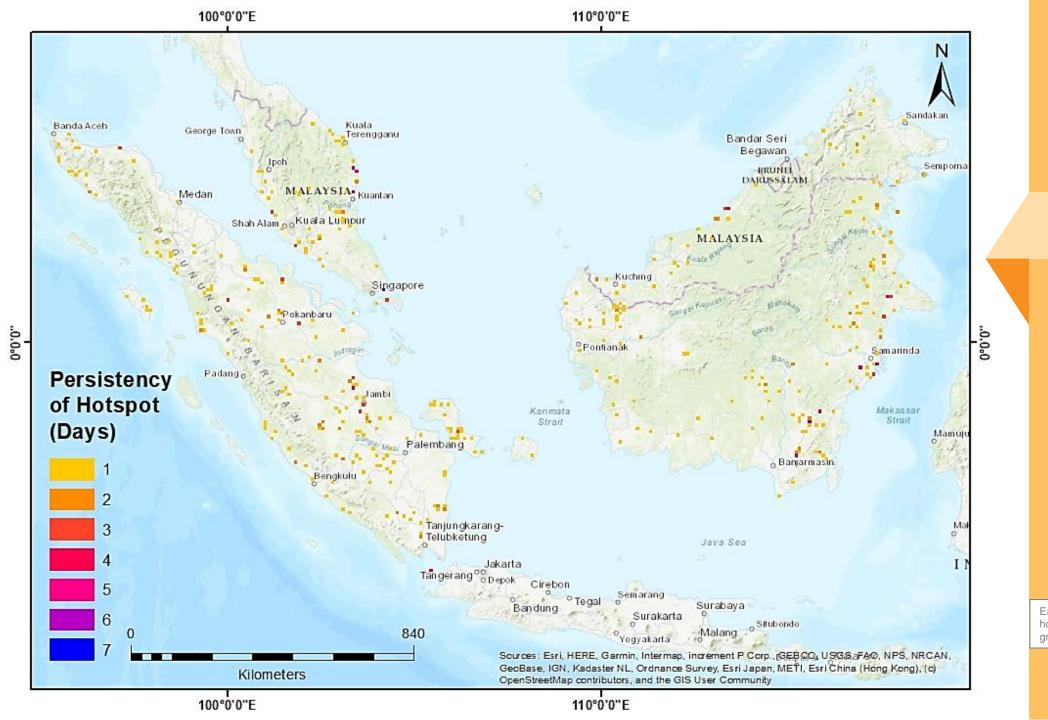




Hotspot Distribution by Peatland & Landuse Map

DATA	SOURCE
Peatland	Kesatuan Hidrologis Gambut
Non RSPO Oil Palm boundary	WRI & Greenpeace (https://data.globalforestwatch.org)
Timber Concession boundary	WRI (https://data.globalforestwatch.org)
Concession	• • • • •

06 June 2022 – 12 June 2022





Hotspot Persistency Map

Each grid represents the number of days hotspots were detected within the 10km X 10km grid between 06 June 2022 – 12 June 2022

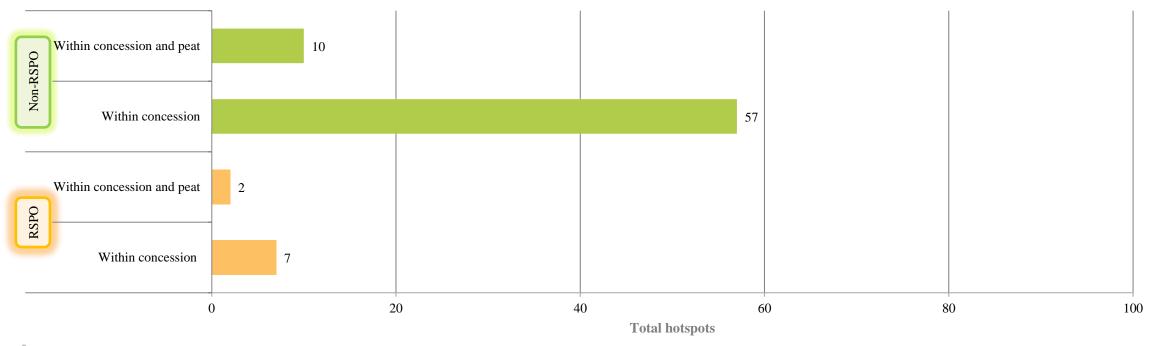


JUN2022_WK02 Hotspot

Malaysia & Indonesia (Sumatera & Kalimantan) Region







^{*} Non RSPO Oil Palm Concession location data was derived from data down loaded from the Greenpeace website (http://www.greenpeace.org/seasia/id/Global/seasia/Indonesia/Code/Forest-Map/en/data.html).

The website states that these data was "compiled by Greenpeace (2015) based on agriculture plantations maps, provided by the Planning Department of the Ministry of Forestry, Indonesia, downloaded on July 29 2010 (appgis.dephut.go.id/appgis/kml.aspx), supplemented and updated by Greenpeace in several provinces with data gathered from provincial agencies (BPN/BAPPEDA) and corporate submissions, such as to the Roundtable on Sustainable Palm Oil (RSPO)."

As such the data probably overstates the extent of oil palm plantations in some cases, as there are many licenses granted and the oil palm plantation has not been developed. In other cases, it may understate the extent of plantations as it does not take into account smallholders. Nevertheless, this appears to be the best data available of ALL oil palm in Indonesia.

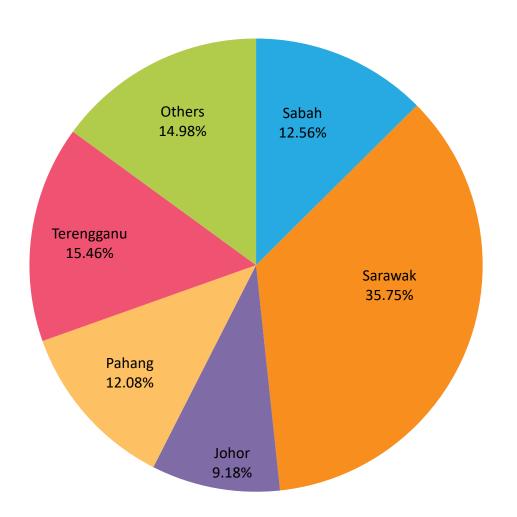
The RSPO concession boundary data was overlaid with this data in the GIS and RSPO concessions were "clipped" out of this data, leaving only "non-RSPO" concessions.

Non-RSPO*: ~19,000,000 ha

RSPO: ~ 4,500,000 ha

Distribution of Hotspots by State in Malaysia



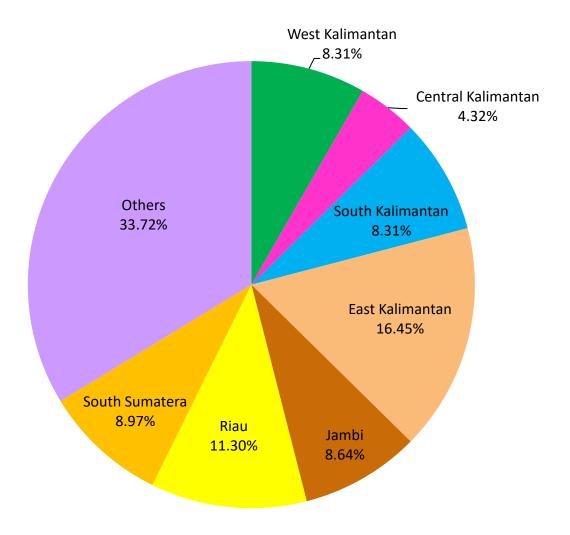


State	Total	
Sabah	26	
Sarawak	74	
Johor	19	
Pahang	25	
Terengganu	32	
Others	31	
Total	207	

Distribution of Hotspots by Region in Indonesia



Region	Total
West Kalimantan	50
Central Kalimantan	26
South Kalimantan	50
East Kalimantan	99
Jambi	52
Riau	68
South Sumatera	54
Others	203
Total	602







No. of Member/s	Date of Acquisition	District/Regen cy	Province/State	Country	No. of Hotspots
1	7-Jun-22	Ketapang	West Kalimantan	Indonesia	1
1	7-Jun-22	Batang Hari	Jambi	Indonesia	1
1	7-Jun-22	Ketapang	West Kalimantan	Indonesia	
	10-Jun-22	Kotabaru	South Kalimantan	Indonesia	2
1	10-Jun-22	Kapuas	Central Kalimantan	Indonesia	2
	10-Jun-22	Kapuas	Central Kalimantan	Indonesia	
1	30-May-22	Kanowit	Sarawak	Malaysia	1
5				Total Hotspots	7



ASEAN Weather Outlook

Source: The ASEAN Specialised Meteorological Centre

Regional Weather & Haze Outlook

GsMaP Daily Average Rainfall from 2022-06-06 to 2022-06-12 30.0 25.0 20.0 1_{5.0} E 10.0 7.5 5.0 rocessed by ASEAN Specialised Meteorological Centre

It was cloudy and showers fell over most of the ASEAN region even though it was relatively dry over the Mekong sub-region and Borneo. Although isolated hotspots were detected in Sumatra and a few hotspots were also detected in Kalimantan, Sulawesi as well as parts of the Mekong sub-region, hotspot and smoke haze activities remained subdued in the ASEAN region and no smoke haze was observed.

It is expected to remain wet over much of the ASEAN region in the coming days and the prevailing wet conditions are expected to contribute to continued suppression of hotspot activities.

Source: The ASEAN Specialised Meteorological Centre



Alert Level

LEVEL 0	Stay vigilant.
LEVEL 1	Dry season for the northern ASEAN region.
LEVEL 2	Exceeding 150 hotspots in 2 consecutive days in Northern ASEAN with dense smoke plumes; dry weather persisting; and prevailing winds blowing from the Mekong sub-region. Increasing risk of transboundary haze in the region.
LEVEL 3	Significant and persistent hotspot activities with widespread moderate to dense smoke haze observed over 2 or more consecutive days; dry weather persisting; and prevailing winds blowing towards ASEAN countries.

Over the past week, there have been widespread shower activities over much of the Mekong sub-region. The wet weather has helped to subdue the overall hotspot activity and no significant smoke haze was observed in recent days. With rainy weather forecast to persist over the northern ASEAN region in the coming days, hotspot and smoke haze activity is expected to remain generally subdued.

06 June 2022 – 12 June 2022





For next week, the RSPO Secretariat would like to recommend the following measures to Growers:

- Please ensure that the operation area has developed fire prevention measures for the dry season:
 - supply appropriate well-maintained fire mitigation tools (fire extinguisher, fire truck)
 - establish of fire break (wide road, vacant land) within the planted area
 - inform workers and communities about the fire drill procedure
 - minimize outdoor activities and stay hydrated if the haze season occurred
- For the southern and most part of ASEAN region which has been forecasted to have a wet weather, we suggest that good management measures are put in place to prepare for the following risks:
 - high risk of surface runoff in the estate area which may result in erosion and landslide
 - stay vigilant of water level and keep informed on local news of the flood in high-risk area
 - tendency for the formation of road potholes, which may necessitate additional maintenance and repair costs.



Find out more at www.rspo.org