

# PT. SAHABAT MEWAH DAN MAKMUR

(Member of Austindo Nusantara Jaya Agri)

# Belitung Timur Regency, Kepulauan Bangka Belitung Province

# **Indonesia**

**Summary of SIA dan HCV Report** 

October 2015

#### **Summary of SIA and HCV Assessment Report**

#### 1. Executive Summary

Partnership Plantation Area of PT. Sahabat Mewah dan Makmur (PT. SMM) has obtained Calon Petani Calon Lahan (CPCL) for 322 (three hundreds twenty two) farmers that signed by Head of East Belitung Regency, covering area of 599,50 Ha. Kemitraan PT. SMM located in Dendang Village, Simpang Tiga Village, Simpang Pesak Village, Tanjung Kelumpang Village and Limbongan Village. These villages are in Dendang District, Simpang Renggiang District, Simpang Pesak District and Gantung District. All location are in East Belitung Regency, Bangka Belitung Province.

Table 01. Area of Plantation Partnership Program PT. SMM

No	Village	District	Farmers	Area (Ha)
1	Dendang	Dendang	43	54,0
2	Simpang Tiga	Simpang Renggiang	30	49,0
3	Simpang Pesak	Simpang Pesak	34	66,5
4	Tanjung Kelumpang	Simpang Pesak	32	64,0
5	Limbongan	Gantung	183	366,0
			322	599,5

Scope area of SIA Assessment is covering some villages such as Dendang, Balok, Nyuruk, Jangkang, Jangkar Asam, Lilangan, Limbongan, Batu Penyu, Tanjung Kelumpang, Simpang Pesak, Dukong, Simpang Tiga, Renggiang, and Kelubi. This assessment conducted to identify the socio-economy condition of the community, issue, problems, the impact of the partnership plantation, assess the implementation of the social activity the company has done, examine the perceptions, expectations and desires of the communities, identify the stakeholders associated with the corporate events and formulated a plan for the management and monitoring of the social enterprise.

In 2014 PT. SMM hired Faculty of Forestry Bogor Agriculture Institute Lead by Dr. Ir. Nyoto Santoso, MSi. a RSPO approved HCV Lead Assessor to conduct HCV and SIA assessment with a team of experts.

Based on the result of HCV Assessment, there is no primary forest found in the Partnership Plantation area of PT SMM. The forests that still exist are in the form of secondary forest, shrub, bush, open land, water body, oil palm plant,. In general, founded on the HCV Assessments, HCV 1 (HCV1.2 area of 0.5 Ha, HCV 4 (HCV4.1 area of 7.27 Ha) and HCV 6 area of 0.75 Ha. Some area has been found to contain more than one HCV.

The area of partnership plantation of PT. SMM consist of 5 (five) unit of soil type, which are: Soil Association of Podsolik Plintik and Podsolik Haplik, Soil Association of Podsolik Kandik and Oksisol Haplik, Podsolik Plintik, Podsolik Haplik and Podsolik Kandik.

#### 2. Scope of The HCV & SIA Assessment

#### **Company Information and Contact Person**

Company Name : Partnership Plantation Area of PT. Sahabat Mewah dan

Makmur

RSPO Membership Number : 1-0032-07-000-00 (registered as PT. Austindo Nusantara

Jaya Agri)

Capital Status : Foreign Investment

Project Address : Dendang, Gantung, Simpang Pesak and Simpang Renggiang

District, those District are belongs to Belitung Timur

Regency, Kepulauan Bangka Belitung Province

Head Office Address : Gedung Atrium Mulia, Jl. HR. Rasuna Said, Kav. B 10-11,

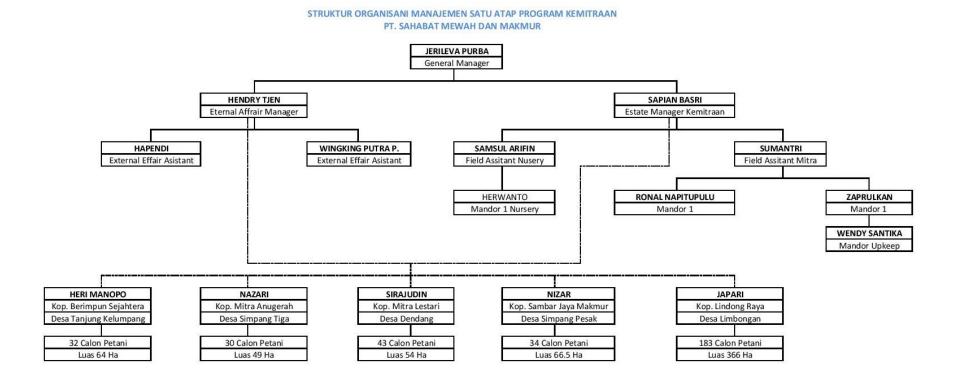
Kuningan Jakarta Selatan, 12910

Telephone : +62-21-1965177

Type of Business : Oil Palm Plantation and Mill

Contact Person : antoperis.tarigan@anj-group.com

Figure 01. Organizational Chart of PT. SMM Plantation Partnership Program

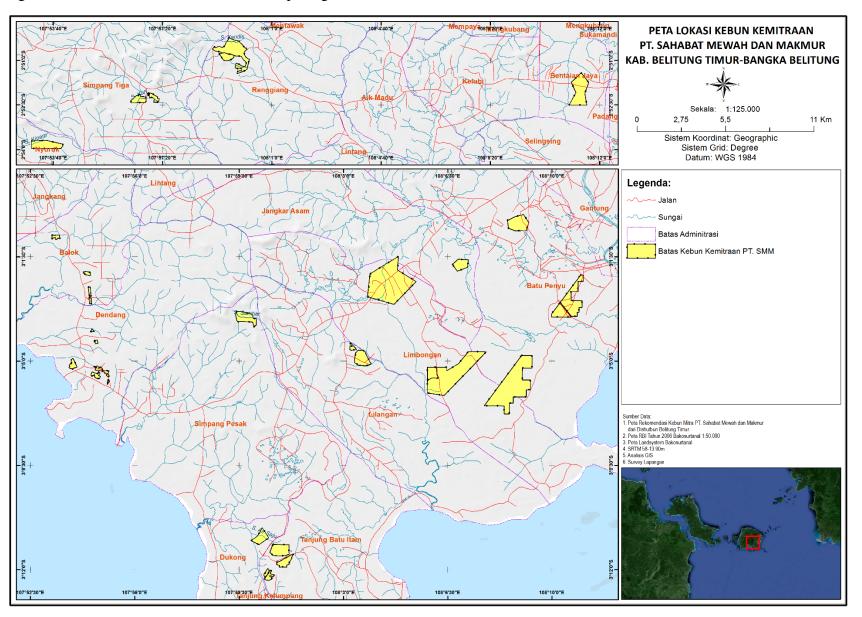


#### List of Legal Documents Plantation Partnership Program of PT. SMM

- Bupati (Head of Regency) Decree of Belitung Timur Regency No 188.45-260 Year 2015 about Calon Petani Calon Lahan (Prospective Farmers and Prospective Land) members of Palm Oil Plantation Partnership Program between Berimpun Farmers Group, Tanjung Kelumpang Village, Simpang Pesak District and PT. Sahabat Mewah dan Makmur, for area 64 Ha.
- 2. Bupati (Head of Regency) Decree of Belitung Timur Regency No 188.45-104 Year 2015 about Calon Petani Calon Lahan (Prospective Farmers and Prospective Land) members of Palm Oil Plantation Partnership Program between Sambar Jaya Makmur Farmers Group, Simpang Pesak Village, Simpang Pesak District and PT. Sahabat Mewah dan Makmur, for area 70,5 Ha.
- 3. Bupati (Head of Regency) Decree of Belitung Timur Regency No 188.45-641 Year 2012 about Calon Petani Calon Lahan (Prospective Farmers and Prospective Land) members of Palm Oil Plantation Partnership Program between Farmers of Dendang Village, Dendang District and PT. Sahabat Mewah dan Makmur, for area 59,5 Ha)
- 4. Bupati (Head of Regency) Decree of Belitung Timur Regency No 188.45-778 Year 2014 about Calon Petani Calon Lahan (Prospective Farmers and Prospective Land) members of Palm Oil Plantation Partnership Program between Farmers of Simpang Tiga Village, Simpang Renggiang District and PT. Sahabat Mewah dan Makmur, for area 52 Ha.
- 5. Bupati (Head of Regency) Decree of Belitung Timur Regency No 188.45-108 Year 2015 about Calon Petani Calon Lahan (Prospective Farmers and Prospective Land) members of Palm Oil Plantation Partnership Program between Farmers of Limbongan Village, Gantung District and PT. Sahabat Mewah dan Makmur, for area 366 Ha.
- 6. Statement of Environmental Management and Monitoring Undertaking (Surat Pernyataan Kesanggupan Pengelolaan dan Pemantauan Lingkungan Hidup/SPPL) from 43 (forty tree) farmers of Dendang Village for area 54 Ha.
- 7. Statement of Environmental Management and Monitoring Undertaking (Surat Pernyataan Kesanggupan Pengelolaan dan Pemantauan Lingkungan Hidup/SPPL) from 30 (thirty) farmers of Simpang Tiga Village for area 49 Ha.
- 8. Statement of Environmental Management and Monitoring Undertaking (Surat Pernyataan Kesanggupan Pengelolaan dan Pemantauan Lingkungan Hidup/SPPL) from 34 (thirty four) farmers of Simpang Pesak Village for area 66,5 Ha.

- 9. Statement of Environmental Management and Monitoring Undertaking (Surat Pernyataan Kesanggupan Pengelolaan dan Pemantauan Lingkungan Hidup/SPPL) from 32 (thirty two) farmers of Tanjung Kelumpang Village for area 64 Ha.
- 10. Bupati (Head of Regency) Decree of Belitung Timur Regency No 503/018/IL/BPMPT/2015 Year 2015 about Environment Permit of Plantation Partnership Program, Limbongan Village, Gantung District, Belitung Timur Regency.
- 11. Statement of High Conservation Value Management and Monitoring Undertaking between Mitra Lestari Cooperative of Dendang Village and PT. SMM management.
- 12. Statement of High Conservation Value Management and Monitoring Undertaking between Mitra Anugrah Cooperative of Simpang Tiga Village and PT. SMM management.
- 13. Statement of High Conservation Value Management and Monitoring Undertaking between Sambar Jaya Makmur Cooperative of Simpang Pesak Village and PT. SMM management.
- 14. Statement of High Conservation Value Management and Monitoring Undertaking between Berimpun Raya Cooperative of Tanjung Kelumpang Village and PT. SMM management.
- 15. Statement of Social Impact Assessment Management and Monitoring Undertaking between Mitra Lestari Cooperative of Dendang Village and PT. SMM management.
- 16. Statement of Social Impact Assessment Management and Monitoring Undertaking between Mitra Anugrah Cooperative of Simpang Tiga Village and PT. SMM management.
- 17. Statement of Social Impact Assessment Management and Monitoring Undertaking between Sambar Jaya Makmur Cooperative of Simpang Pesak Village and PT. SMM management.
- 18. Statement of Social Impact Assessment Management and Monitoring Undertaking between Berimpun Raya Cooperative of Tanjung Kelumpang Village and PT. SMM management.

Figure 02. Location of Plantation Partnership Program PT. Sahabat Mewah and Makmur



#### 3. Assessment Process and Procedure

HCV Assessor team, which involved experts in Biodiversity, Environmental Services, Social and Culture and Supported by Geographic's Information System (GIS) expert, had conduct field data collection began on 3 November 2014 until 6 November 2014. Data collection was facilitated by PT. SMM staff and assisted by the village community. Likewise with Social Impact Assessment (SIA) that conducted in the same time.

The HCV and SIA assessment of Plantation Partnership Program of PT. SMM lead by Dr. Ir. Nyoto Santoso, MSi. a RSPO approved HCV Assessor with capacity as Team Leader. His expertise is in Biodiversity Management and Conservation. He was assisted by HCV experts from Bogor Agriculture Institute. The HCV Assessment Methodology is described in Table 02, below:

Table.02 HCV Assessment Process, Methodology, and Data Achievement

Assessment Process	essment Process Methodology	
Mapping and Landscape	pping and Landscape Field data collection to verify	
	secondary data and	information found into a map
	information such as	and conducting analyses on it.
	protected/conservation area,	
	road, river, boundaries, soil	
	types and classes,	
	topography, and; to conduct a	
	comprehensive overview of	
	the area.	
Fauna (Wildlife) Aspect	Qualitative field assessment	Qualitative condition of the
	(rapid assessment. Direct	habitat; endangered, critical
	field observation; interview	and protected wildlife species
	and discussion with	within the list of IUCN and
	stakeholder, such as local	the prevailing regulation and
	community, staffs of the	its distribution; location of
	company and other related	wildlife species encounter;
	parties.	reduced wildlife habitat

Flora Aspect	Interview and direct field	Data of flora with particular		
	survey; initial mapping of	status, species protected b		
	ecosystem distribution;	the Indonesia government or		
	observation on forest	assumed to be endangered in		
	structure, species density or	the IUCN list. Threat and		
	dominance on each type of	opportunity to maintain the		
	ecosystem	area.		
Social, Economic, and	Interview and field visit using	Traditionally protected area,		
Cultural Aspect	FGD ( Focus Group	level of dependency toward		
	Discussion) and list of	the area, environmental		
	structured questions.;	services related to the		
	collection data on the	assessed area.		
	village's demography,			
	custom, culture and			
	community's relation with			
	forest.			

#### SIA Assessment used 3 (three) methods, namely:

- 1. Secondary Data Collection, achieved from relevant parties, to establish the identification and analysis of SIA document PT SMM Partnership Plantation Area.
- 2. Field Observation, to achieve information through direct field monitoring about anything related to social economy condition within and around PT SMM Partnership Plantation Area.
- 3. Interview, to deeply know about problems appropriate with expertise and authority of each key respondent.

HCV Consultation Public held on November 5<sup>th</sup>, 2014 in PT. SMM Office,. This Consultation Public was conducted to obtain feedback toward HCV findings from related parties. The process of Public Consultation, and the feedback and commentary from the participants was documented to provide inputs in finalization of HCV and SIA Report.

Public Consultation was attended by the Faculty of forestry Bogor Agriculture Institute, PT SMM employee, Forestry Service of Belitung Timur, Plantation Service of Belitung Timur, Local government, Head of Custom and head of the villages.

#### 4.a. Summary of SIA Findings

**Demography.** The location permit of PT SMM Partnership Plantation Area located in Dendang, Gantung, Simpang Pesak and Manggar (Belitung Timur Regency), Kepulauan Bangka Belitung Province, with the total population of 30,943 peoples, with the Ethnicity population dominated by Melayu (Belitung), and in majority Moslem. Community primary livelihoods are farmer, the education facilities are Elementary School, Junior High School and Senior High School. The health facilities provided are Puskesmas, Puskesdes, Posyandu and Polindes.

**Economy.** The main income for Community is Pepper Farmer, Rubber Farmer, and worker at plantation or mining with average income per month in 2014 based on sampling data is about Rp. 1.640.000,- up to Rp. 4.352.000,-./month.

**Socio-Cultural Aspect.** Community around PT SMM are open to accept the village development programs by government, community also make relationship/communication and cooperation with the outsider/immigrant such as PT. SMM workers. The communities still maintain local culture such as religious day and custom ceremony.

**Environmental Aspect.** At the moments, communities feel there is no significant impact of company activities, the community still can get a clear water from the river that exist around their villages both in dry and rain season.

**Strategic Issues.** Based on the result of Forum Group Discussion (FGD), the community want the Partnership Plantation Project with PT. SMM will be start immediately. The Plantation Partnership program are using the land that owned by the community. The community gives the land for palm oil to increase the community income. It makes no issues about land ownership. The main issue is community want the project will be start immediately.

#### 4.b. Summary of HCV Findings

Partnership Plantation Area of PT SMM is covering of 233,5 Ha. HCV Assessment Report showed that identified HCV Area are **HCV 1** (HCV1.2 area of 0.5 Ha), **HCV 4** (HCV4.1 area of 7.27 Ha) and **HCV 6** area of 0.75 Ha. Some areas have been found to contain more than one HCV. This Assessment used the Indonesia HCV Identification Toolkit version June 2<sup>nd</sup>, 2008 and High Conservation Value Area Development and Monitoring Project Draft issued by HCV RSPO Indonesia Working Group on August 2009.

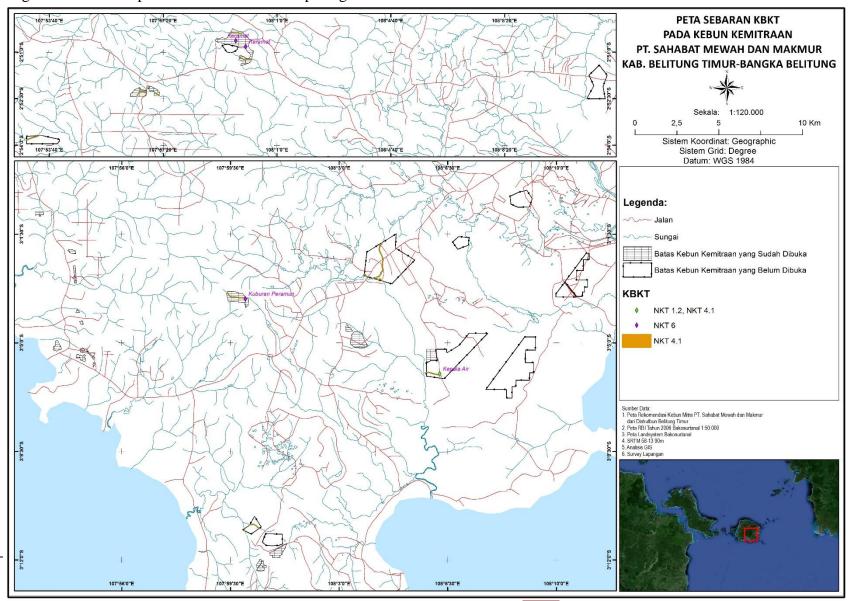
As some areas have been found to contain more than one HCV, the total HCV are identified in Partnership Plantation Area of PT SMM is 8.52 Ha or 1,42 % of the CPCL (Location Permit for Partnership Program), that provide in Table. 04:

Table 03. List of HCV in PT SMM Partnership Plantation Area

No	Location Name	HCV Area	Area (Ha)	Area per HCVA (ha)		
				NKT 1.2	NKT4.1	NKT 6
1	Head Water of Sembulu River	NKT 1.2, 4.1, 6	0.50	0.50		
2	Riparian of Sambar River	NKT 4.1	2.20		2.20	
3	Riparian of Kuri River	NKT 4.1	0.66		0.66	
4	Riparian of Aik Ruak River	NKT 4.1	1.45		1.45	
5	Riparian of Anak Kandis River	NKT 4.1	1.21		1.21	
6	Riparian of Sembulu River	NKT 4.1	1.75		1.74	
7	Liring (A) Forest Sacred	NKT 6	0.20			0.20
8	Liring (B) Forest Sacred	NKT 6	0.03			0.03
9	Paramun Graves	NKT 6	0.02			0.02
10	Sembulu Head Water	NKT 6	0,50			0,50
TOTAL HCV AREA			8.52	0.50	7.27	0.75
% HCVA equal to Location Permit Area			1,42			

Note: Area coverage of each HCV did not describe the total area of identified HCV, since there were overlapping areas of the identified HCV on the same block/grid.

Figure 03. HCV Map of Plantation Partnership Program PT. SMM



## Land Use Change (LUC) Analysis of PT. SMM Partnership Plantation Area

Land Use Change (LUC) Analysis of PT. SMM Partnership Plantation Area already done, and the analysis are include in HCV Identification Report. LUC Analysis was conducted by Faculty of Forestry, Bogor Agricultural Institute lead by Dr. Ir. Nyoto Santoso, MSi. The LUC Analysis was done using multi time scene Landsat 7 interpretation which the acquisition date are on July 2<sup>nd</sup>, 2005, April 22<sup>nd</sup>, 2011 and June 22<sup>nd</sup>, 2013. The result of LUC Analysist in Plantation Partnership of PT. SMM shows that there is no primary forest and peat land in the area. The land cover of the area are classified in 6 (six) land cover classes, Shrub, Bush, Secondary Regrowth, Open Land, Water Body and Oil Palm.

Figure 04. Landsat TM5 Image Map of Plantation Partnership Program PT. SMM 2005

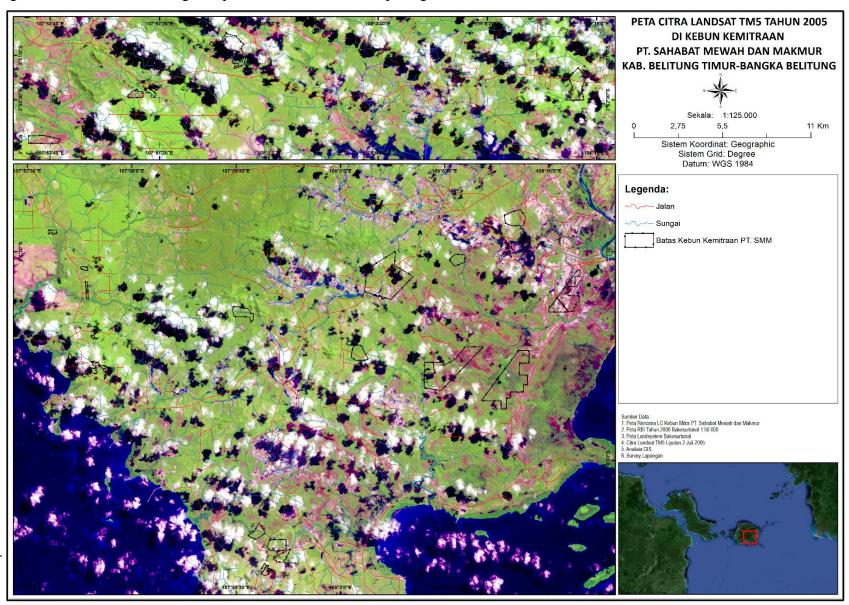


Figure 05. Land Cover Map of Plantation Partnership Program PT. SMM 2005

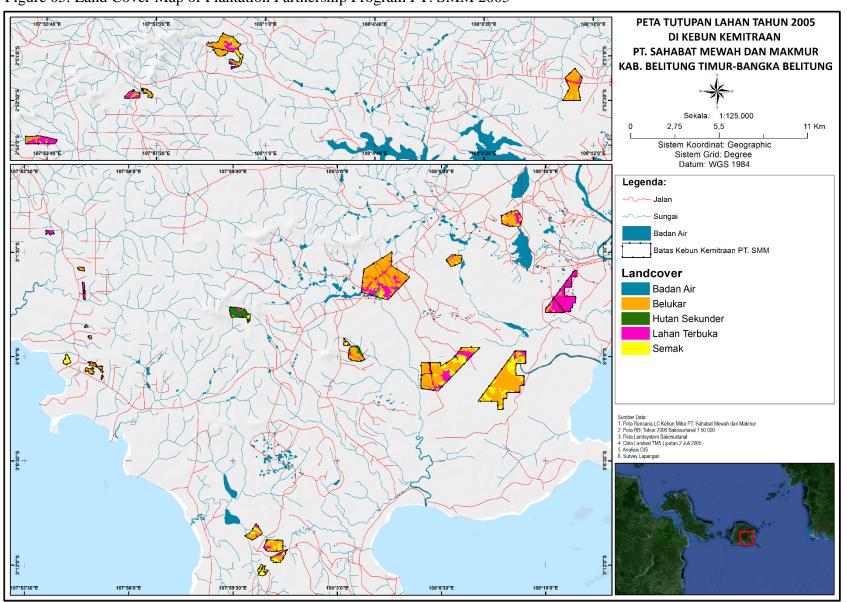


Figure 06. Landsat L7 Image of Plantation Partnership Program PT. SMM 2011

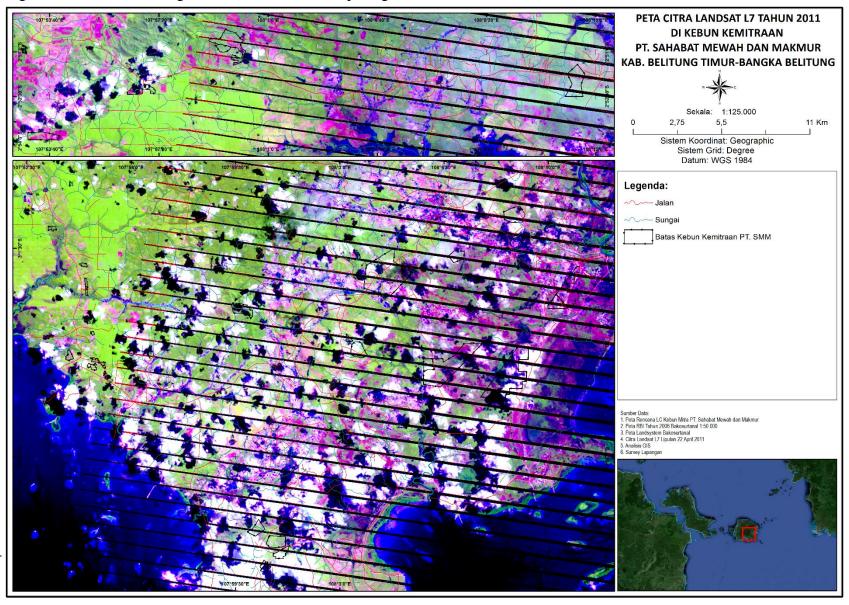


Figure 07. Land Cover Map of Plantation Partnership Program PT. SMM 2011

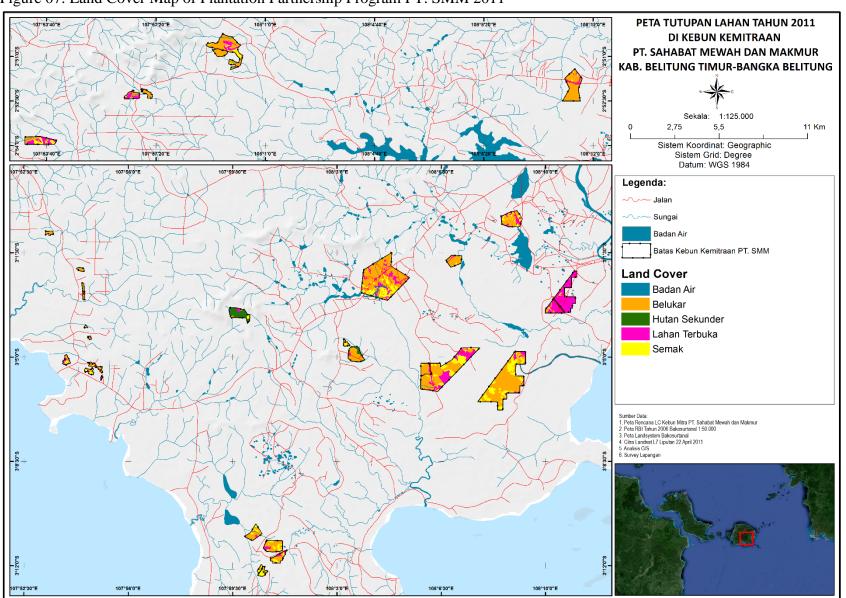


Figure 08. Landsat OLI8 Image of Plantation Partnership Program PT. SMM 2013

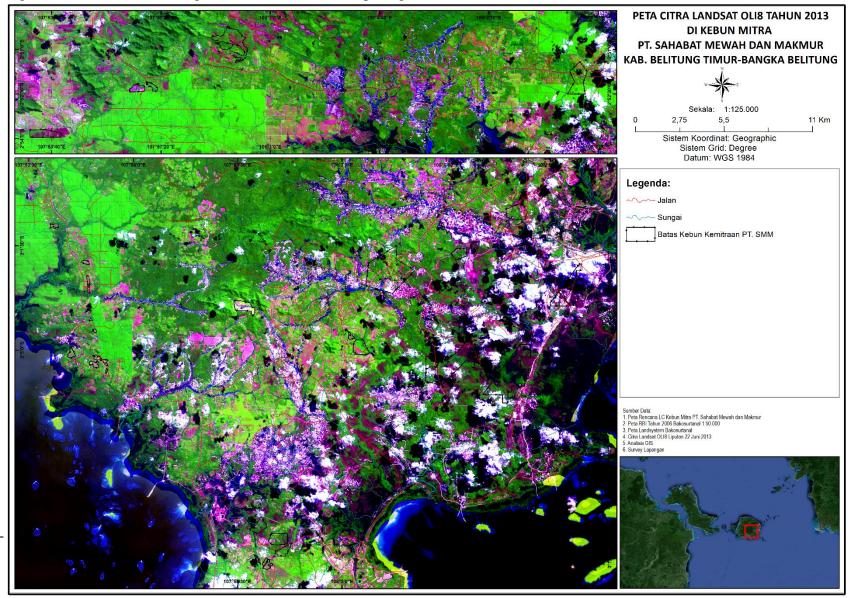
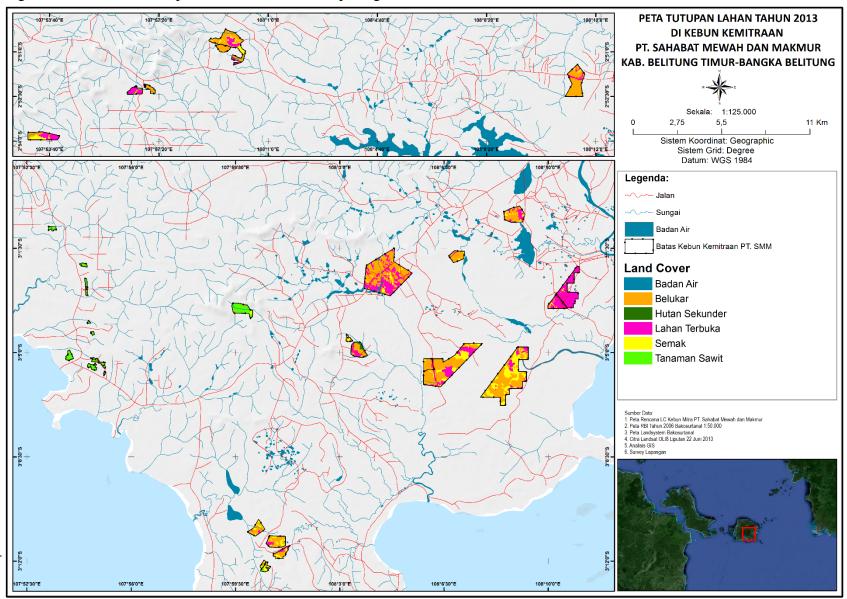


Figure 09. Land Cover Map of Plantation Partnership Program PT. SMM 2013



#### 5. Internal Responsibility

#### Formal Sign-off by Assessor and Company

This document is the Summary of SIA (Social Impact Assessment) and HCV (High Conservation Values) Assessment of PT SMM Partnership Plantation Area.

Dr. Ir. Nyoto Santoso, MS

Team Leader HCV and SIA FAHUTAN IPB

## Statement of Responsibility Acceptance for Assessments.

The Assessment result of the Social Impact Assessment (SIA) and High Conservation Value (HCV) Assessment of PT. Sahabat Mewah dan Makmur Partnership Plantation Area by Faculty of Forestry Bogor Agriculture Institute will be applied as part of the guidelines in developing and managing PT. Sahabat Mewah dan Makmur Partnership Plantation Area.

Jerikva Purba

General Manager of PT. SMM

Sonny Sunjaya Sukada

Sustainability Director of ANJ