

RSPO New Planting Procedure Summary Report of SEIA and HCV Assessment

PT. NABIRE BARU

Nabire Regency Papua Province Indonesia

1. Executive Summary

PT Nabire Baru is a subsidiary of Goodhope Asia Holdings, Ltd., which has been registered as RPSO member since December 2014, committed to develop a sustainable palm oil management system. PT Nabire Baru has conducted the Social Environment Impact Assessment (EIA/AMDAL), High Conservation Value (HCV) identification and Social Impact Assessment (SIA) as required base on RSPO Principle and Criteria.

PT Nabire Baru is located in the Sima Village, Wami Village and Wanggar Pantai Village of Yaur and Yaro District, Nabire Regency, Papua Province, Indonesia. PT Nabire Baru geographically situated at 135° 9'43.05" - 135°18'25.20"E and 3°22'24.46" -3°31'8.77"S with an altitude between 1-230 asl. PT Nabire Baru obtain its location permit from the Regent of Nabire through a Decree No. 74 Year 2010 dated June 4, 2010 regarding to the location permit for palm oil cultivation purposes of PT Nabire Baru with an area of 17,000 Ha. The permit extended by Regent of Nabire decree No. 71 Year 2012 dated July 24, 2012 covering an area of 17,000 Ha. PT Nabire baru obtained its Environmental Permit through a Papua Governor Decree No. 503/315/year 2014 dated 26 Agustus 2014 regarding to Environmental Permit of Palm Oil Plantation and palm oil processing Mill by PT Nabire Baru in the District Yaur and Yaro Nabire Regency. PT Nabire Baru obtained its Land Use Title from National Land Authority with a certificate No. 159/HGU/BPN RI/2014 and consist of HGU No 0004-No. 0009 year 2014 with an area of 11.610,32 Ha. For Plasma (Scheme Smallholders) area of PT Nabire Baru obtained its Land Use Title from National Land Authority with a certificate No. 159/HGU/BPN RI/2014 and consist of HGU No 00013-No. 00016 year 2014 with an area of 2.914,35 Ha. Total Areal of PT Nabire Baru recently is 14.524,67 Ha.

Based on decree of ministry of forestry, the location permit of PT. Nabire Baru is a part of Other Land Use (APL) and base on Land Use Spatial Plan of Nabire Regency, the concession of PT Nabire Baru is a part of wetlands agricultural area. The High Conservation Value Area (HCV) Assessment of PT. Nabire Baru was prepared by Assessor from Faculty of Forestry, Institut Pertanian Bogor (IPB). The team was led by Ir. Nyoto Santoso, MS (RSPO - Approved Assessor). The assessment was carried out from January to Februari, year 2011 and it had been re-verified in the November 2014 due result of Cadastral that affect the change of PT Nabire Baru's size Hectaragae. The locations of villages this assessment includes Sima, Wami and Wanggar Pantai. The methods of HCV area identification were accordance with a Toolkit for Identification High Conservation Values in Indonesia version 2 (2008) and RSPO Principles and Criteria. The HCV assessment result showed that there is no primary forest and peat soil in the location permit of PT Nabire Baru. The identified HCV Area within PT Nabire Baru concession consists of HCV 1.2, HCV 1.3, HCV 4.1, HCV 4.2 and HCV 5.

The results of Social Impact Assessments (SIA) has shown that developements of palm oil plantation have potential and significants impacts by The presence of PT Nabire Baru towards social sustainable for local community. The positive impacts or benefits generated towards the surrounding communities are employment and business opportunities, better accessibility and the development of village infrastructures. While the negative impacts generated are such as increased pollution as a result of the use of chemicals, fertilizers and soil surface erosion, increased dust, social conflict and so on. The Local people land had been identified through a free, prior, informed consent (FPIC) customary right consultation process with involving a chief of clan and customary elder from all tribes.

2. Scope of EIA, SIA and HCV Assessment

2.1. Organizational Information and Contact Person

Table 1.	PT. Nabire Bar	L Company P	Profile and	Information
		a company i	rome and	Innormation

Profile	Information
Company name	PT. Nabire Baru
Subsidiary of	Goodhope Asia Holdings, Ltd.
RSPO Membership Number	1-0175-14-000-00, dated 2 nd December 2014
Deed of Establishment	Notary Agustina, SH No. 87 dated 23 rd July 2008
Capital Status	Foreign Investment (PMA)
Taxpayer Notification Member	02.012.600.9-063.000
Company address	Menara Global, 5th Floor, Jl. Jend. Gatot Subroto
	Kav. 27, Jakarta 12950
Type of Business	Oil Palm Plantation and Processing
Contact Person	Wilton Simanjuntak
	Email: <u>wiltons@goodhope-id.com</u>
Site Location	Yaur and Yaro District, Nabire Regency, Papua
	Province, Indonesia
Geographical Location	135° 9'43.05" – 135°18'25.20"E
	3°22'24.46" –3°31'8.77"S

2.2. List of Legal Documents and regulatory permits related to new development

The List of Legal Documents and regulatory permits related PT. Nabire Baru new development planting procedure presents on following table.

Tabel 2. List of legal documents and regulatory permits related PT. Nabire Baru new development.

No.	License and Recommendation	Issued By	Number	Note
1.	Deed of Establishment	Notary Agustina, SH	Act No. 87	23 rd July 2008
2.	Location Permit	Head of Nabire Regency	No. 74 Year 2010 covering of 17.000 Ha area	4 th June, 2010
3.	Extension of Location Permit	Head of Nabire Regency	No. 71 Year 2012 covering of 17.000 Ha area	24 th July 2012
4.	Plantation Business Permit (IUP)	Governor of Papua	No. 02/SK.IUP/KS/2014 covering of 17.000 Ha area	15 th April 2014
5.	Environmental Permit	Governor of Papua	No. 503/ 315/ year 2014	26 th August 2014
6.	Land Use Title (HGU)	National Land Authority	No. 159/HGU/BPN RI/2014 covering of 11.610, 32 ha for Inti (Nucleus) and 2,914.35 ha for scheme Smallholders (Plasma)	24 th October 2014

The list of other documents or guidance related to PT Nabire Baru New Planting Procedure shows as below:

- Report of Social and Environmental Impact Assessment (AMDAL) of PT Nabire Baru by CV Widya Cipta Buana, 2014.
- Report of RKL/RPL (Environmental Management and Environmental Monitoring Workplan Exercise) PT Nabire Baru by by CV Widya Cipta Buana, 2014.
- Report of Identification and Analysis of High Conservation Value of PT Nabire Baru by HCV Team Faculty of Forestry IPB (Bogor Agriculture University), 2011
- Report of Social Impact Assessment PT Nabire Baru by Faculty of Forestry IPB (Bogor Agriculture University), 2011.





Figure 1. Location Maps of PT Nabire Baru in Indonesia

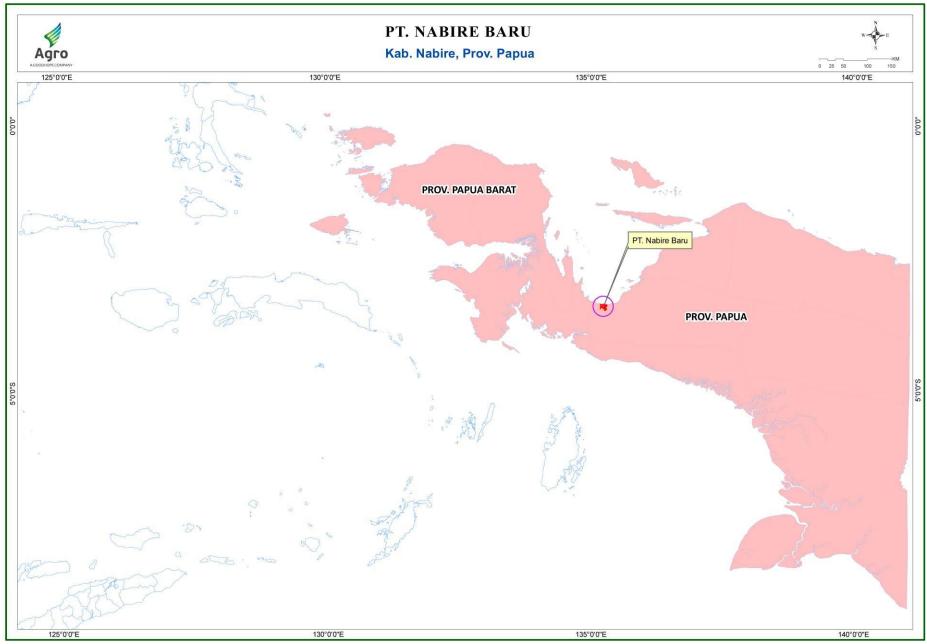
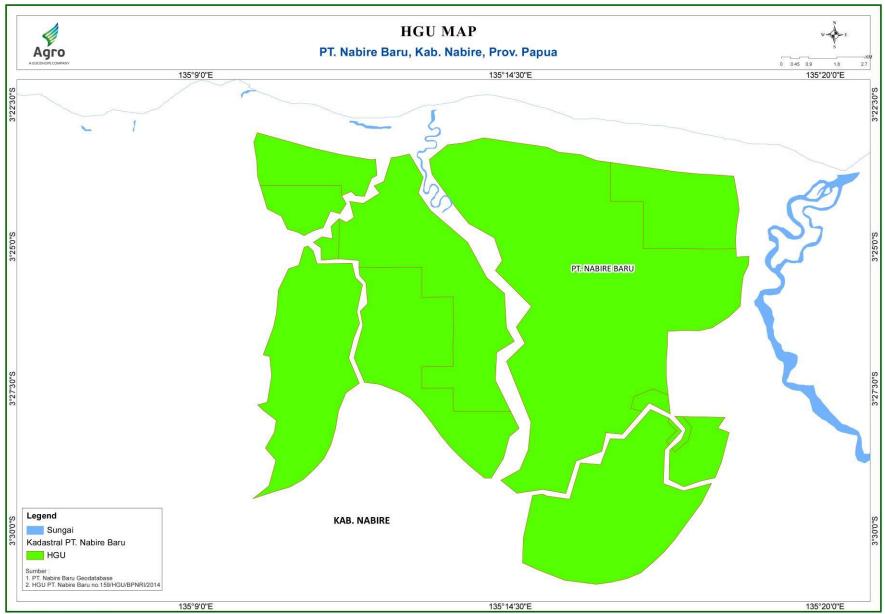


Figure 2. Location Maps of PT Nabire Baru in The Papua Island



ISO A3 Landscape Model 2 - General - 2012

Figure 3. Location Maps of PT Nabire Baru in the Property Level

2.4. Area and time-plan for new plantings

PT Nabire Baru proposed new planting area in the area of its Land Use Title. At the time of this report made, the company is in ongoing activities for clearing and planting. The company started planting since 27 January 2012, and around 6.659,13 Ha has been planted until end of 2016. Beginning from the year 2011, company had practiced selective planting in its permit without endangering identified HCV area. The process of land developement and planting have followed the RSPO New Planting Procedures (NPP). The company still have land within its location permit to develop in the future. The company also has a plan to develop including plasma area (20% of total area utilized) for the surrounding community. Activities undertaken are land acquisition or compensation to land owners in addition to the socialization of plantation development plan or Free Prior and Informed Consent (FPIC). Detail of new planting area is showed in the following table and figure.

PT Nabire Baru	Hectarage (Ha)

 Table 3. Proposed New Development Area of PT Nabire Baru

neetaruge (na)
6.659,13*
5.843,13
816,00
672,93
7.192,70
14.524,67

*) The area planted without NPP are subject to sanction as per RSPO announcement

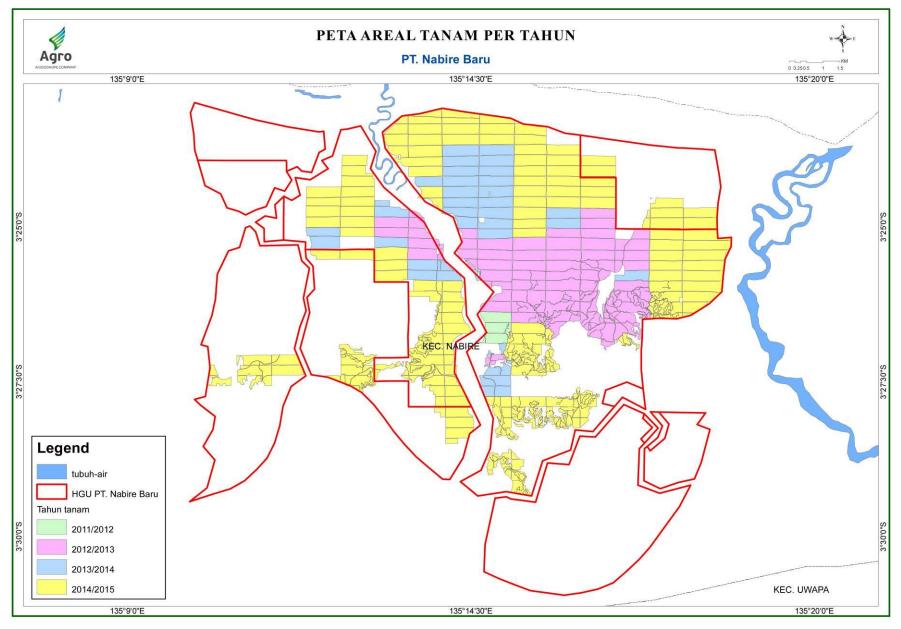


Figure 4. Maps of PT Nabire Baru Planting Areal until 2015

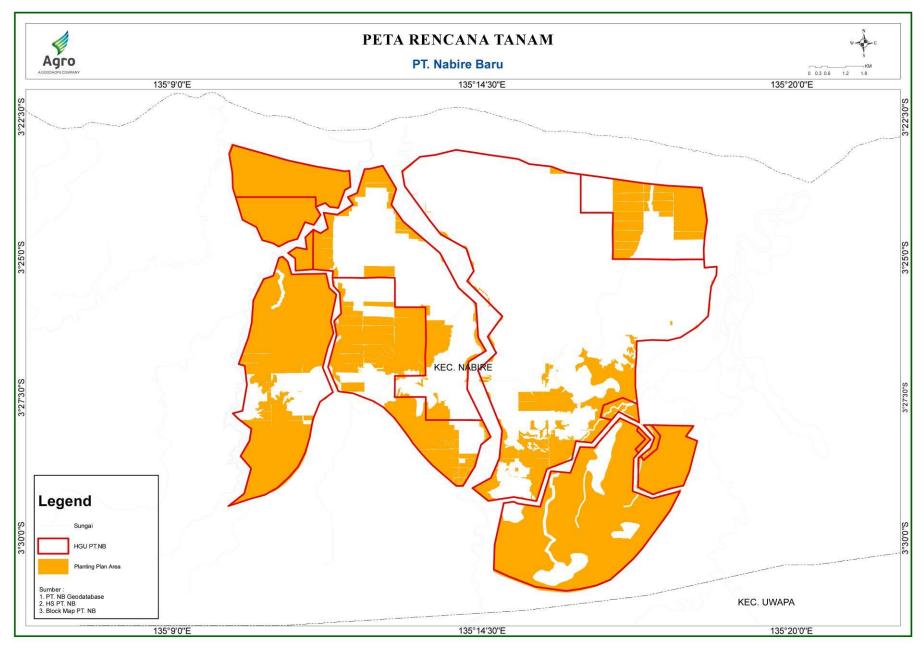


Figure 5. Maps of PT Nabire Baru Planting Plan Areal (started 2016)

3. Assessment Process and Procedure

3.1. Assessor Credential

3.1.1. SEIA Assessor Credential

The SEIA of PT Nabire Baru was conducted by PT Widya Cipta Buana Consultant. This team was consisted of 16 persons and led by Drs Azis Rahman. The Consultant adress is in the Perkantoran Metro JI Venus Barat Kav. 15 Margahayu Raya-Soekarno Hatta. Bandung, West Java 40286. The following table shows the member of EIA Consultant team with their expertises.

Position	Assessor	Qualification
Team Leader	Drs. Azis Rahman	AMDAL A and B
Environmental technique and Water	Dr. Rudi Laksmono, MS	AMDAL A
Quality Specialist	Arie Fitria Indrayana, ST	AMDAL A
Air Quality and Noise Specialist	Drs. Iwan Setiawan	AMDAL A
Biologist	Drs. Bambang Kusharyadi	AMDAL A
	Haikal Suhaidi, Ssi	
	Hendra Mauri, Ssi, MSi	
Soil dan Agriculure Specialist	Ir. Yuswana	
Industrial Technique Specialist	Wawan Dermawan, ST	
Hydrologist, Geologist and Hydro-	Ir. Djajin Prapto Rahardjo	
geologist		
Planologist	Burhanudin, ST	
Public Health	Indri Aprialini, SKM	
Socio-Economic Specialist	Irba Djaja, SP, Msi	
Anthropologist	Dr. JR Mansoben	
	Andreas Goo, SSos	

Table 4. The member of SEIA Consultant team with their experises	Table 4. The member	of SEIA	Consultant team	with their experises	
--	---------------------	---------	-----------------	----------------------	--

3.1.2. HCV Assessor Credential

The HCV assessment of PT Nabire Baru was conducted by HCV team from Faculty of Forestry Bogor, Bogor Agricultural University (IPB) and led by Dr. Nyoto Santoso, MS. The team was consisted of 5 persons. The assessor address is on Faculty of Forestry, Bogor Agricultural University, Campus of IPB Darmaga, Bogor, West Java-Indonesia 16001. Telp.: 62-251- 621947, Fax: 62-251-621947. Website: <u>http://www.fahutan.ipb.ac.id/hcv/index.html</u>. Email: <u>fahutan@ipb.ac.id</u>, <u>hcvteam@yahoo.co.id</u>

Assessor:

Team Leader : Ir. Nyoto Santoso, MS Team Members :

- 1. Handian Purwawangsa, S.Hut, MSi
- 2. Eko Adhiyanto, S.Hut
- 3. Udi Kusdinar, S.Hut
- 4. M. Sayidina Ali, Amd
- 5. Sulfan Ardiansyah, S.Hut

Ir. H. Nyoto Santoso, MS – Lead Assessor

Born in Banyuwangi, 15thMarch, 1962. He is the team leader of Faculty of Forestry HCV & SIA Team, Bogor Agricultural University (IPB). Experts in the Management and Biodiversity Conservation. Holds a Master Degree in the Natural Resources and Environment Management from IPB in 1992. The experience in the environment and biodiversity section has been started since 1987, with studies of Environmental Impact Assessment, Mangrove Ecosystem Management, Inventory Flora & Fauna Mangove Forest Ecosystems, Forest Peat, Tropical Moist Forests and Biodiversity Management Planning in Plantation Forest and Forest Management Planning Conservation Area.

Handian Purwawangsa, S.Hut, MSi-Team Member

Born in Cipanas, 1st January 1979, as a member of HCV Assessment team, he is an expert in the socio-cultural aspect. Holds a master degree from Bogor Agricultural University in the Forestry Science on year 2008. His experience in the SIA assessment process has been started since year 2002.

Eko Adhiyanto, S.Hut-Team Member

Born in Batang, 3rd June 1978 as a member of HCV Assessment team, he is an expert in the flora ecological aspect. Holds a Degree in Forest Resources Conservation and Ecotourism, Faculty of Forestry IPB in 2001. His experience of HCV assessment has been started in the year 2000.

M. Sayyidina Ali, Amd-Team Member

Born in Brebes, April 6th, 1983. He is a member of the team of the Faculty of Forestry HCV team with expertise in the field of GIS. Obtained a bachelor's degree (D3) in the course Ecotourism, Department of Forest Resources Conservation and Ecotourism Faculty of Forestry - IPB in 2005. The experience in the study of HCV as GIS personnel since 2007. We are currently continuing education Tier 1 at the Faculty of Forestry - University Nusa Bangsa - Bogor.

Sulfan Ardiansyah, S.Hut- Team Member

Born in Jember, August 27, 1986. He is a member of the team of the Faculty of Forestry SIA team with expertise as Cultural and Social Assessor. Holds a Degree in Forest Resources Conservation and Ecotourism, Faculty of Forestry IPB in 2008. Experience in the field of SIA study started since 2009, especially in terms of flora ecological aspect.

3.1.3. Social Impact Assessor Credential

The SIA assessment of PT Nabire Baru was conducted by SIA team from Faculty of Forestry Bogor, Bogor Agricultural University (IPB) and led by Dr. Nyoto Santoso, MS. The team was consisted of 5 persons. The assessor address is on Faculty of Forestry, Bogor Agricultural University, Campus of IPB Darmaga, Bogor, West Java-Indonesia 16001. Telp.: 62-251- 621947, Fax: 62-251-621947. Website: <u>http://www.fahutan.ipb.ac.id/hcv/index.html</u>. Email: <u>fahutan@ipb.ac.id</u>, <u>hcvteam@yahoo.co.id</u>

Assessor:

Team Leader : Ir. Nyoto Santoso, MS Team Members :

Handian Purwawangsa, S.Hut, MSi
 Udi Kusdinar, S.Hut
 Jimmy Syahrasyid
 Mustaghfirin, S.Pi

Assessor Credential

Ir. H. Nyoto Santoso, MS – Lead Assessor

Born in Banyuwangi, 15thMarch, 1962. He is the team leader of Faculty of Forestry HCV & SIA Team, Bogor Agricultural University (IPB). Experts in the Management and Biodiversity Conservation. Holds a Master Degree in the Natural Resources and Environment Management from IPB in 1992. The experience in the environment and biodiversity section has been started since 1987, with studies of Environmental Impact Assessment, Mangrove Ecosystem Management, Inventory Flora & Fauna Mangove Forest Ecosystems, Forest Peat, Tropical Moist Forests and Biodiversity Management Planning in Plantation Forest and Forest Management Planning Conservation Area.

Handian Purwawangsa, S. Hut, MSi

Born in Cipanas, 1st January 1979, as a member of HCV Assessment team, he is an expert in the socio-cultural aspect. Holds a master degree from Bogor Agricultural University in the Forestry Science on year 2008. His experience in the SIA assessment process has been started since year 2002.

Udi Kusdinar, S. Hut

Born in Ciamis, 13th March 1984. He is a member of the team of the Faculty of Forestry SIA team with expertise as Cultural and Social Assessor. Holds a Degree in Forest Resources Conservation and Ecotourism, Faculty of Forestry IPB in 2009. His Experience in the field of SIA study started since 2009, especially in terms of Cultural and Social Aspect.

Jimmy Syahrasyid

Born in Surabaya on 19th November 1976 as a member of Faculty of Forestry team with an expertise in the Social aspect. Graduated from Kornita High School on the year 1996.

Mustaghfirin, S.Pi

Born in Demak 16th September 1982, he is a member of Faculty of Forestry team with an expertise in the Socio Cultural Aspect. Holds a Degree from Faculty of Fisheries and Marine Science on the year 2007.

3.2. ASSESSMENT METHODS

3.2.1. SEIA (AMDAL) Methods

The AMDAL Assessment of PT Nabire Baru was covered its concession and its surrounding village. The assessment was conducted based on primary data and secondary data. Those primary and secondary data were collected through field environmental sampling, and survey with purposive proportional sampling; terrestrial studies; stakeholders interview; land use and impact to surrounding community; socio-economic study, health and cultural aspects data collection and reference was made to the national, sector and regional regulations. The assessment data collected were accurate and reliable that can be used to analyze, measure and observe the environmental components which were predictively affected by the Corporate operation and.

Hypothetical significant impacts are assessed in the AMDAL Assessment was covered three aspects includes Geo-Physic-Chemist Aspect, Biological Aspect and Socio-Economic-Cultural Aspects. The following table shows a detail of each aspect in this assessment.

No	Component Aspects	Data Collected	
1.	Geo-Physic-Chemist	Climate; Ambient Air Quality; Noise; Water surface;	
		Erotion; River Water Quality; Ground Water Quality	
2.	Biology	Vegetation; Animals; Coral reef and Water Biota	
3.	Socio-Economic-Cultural	Demography; Population; Social Interaction; Economic; Cultural; Income; the attitude and perspective of society; Educational Level of Society	

Table 5. Type of data collected for PT. Nabire Baru AMDAL assessment

Methodology of PT Nabire Baru's AMDAL assessment consists of 2 (two) methods, they are:

a. Formal Methods

Formal methods are used to determine the magnitude of environmental changes quantitatively using mathematical models. This method is used to estimate the damapak on air quality, noise, erosion, surface water quality, transport, flora and fauna, aquatic biota, the components of social, cultural, economic and public health.

b. Informal Methods

Environmental Standards: The environmental standards method can be used to predict the future impacts of various activities by using the quality standard that had been registered for the agricultural sector (national, or regional regulation).

Analogy

The Analogy method is used to identify the environmental impact which possibly occure in proposed area as a result of various activities. The identified impact will be used as a base and consideration to predict the impacts which could arise in surrounding location with the same ecosystem.

Professional Judgement

The Professional Judgement methods used to predict the impact based on experience of experts. This method will be used if there is a limited data and information in the field and lack of understanding of the impact.

3.2.2. Social Impact Assessment Methods

Social Impact Assessment of PT. Nabire Baru used a framework approach to identify current condition of PT. Nabire Baru, especially to socio-economic aspects and its impacts toward surrounding communities and public perception. The study also prepared the corporate social management plan, containing social activities required to meet the expected condition based on existing condition.

The SIA study use purposive sampling and simple random sampling. For the purposive sampling, samples were determined based on researcher's assessment which is considered as the most appropriate samples to fulfill required data. While simple random sampling used to give an equal opportunity to be taken for every element of the population. Population representation was considered in determining the samples distribution on this random sampling. Framework approach of this assessment is presented below.

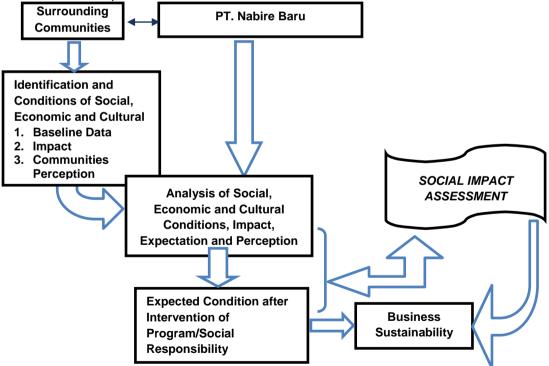


Figure 6. The SIA framework approach of PT. Nabire Baru

PT Nabire Baru SIA assessor team was collected a primary and secondary data and it has been analyzed by using combination of quantitative and qualitative methods. Qualitative analysis puts more emphasis to describe the facts and relationship between all variable found in the field. Based on the both aspects, three types of analysis were conducted as follow:

- > Analysis of Socio-Economic condition of farmers and local communities around PT. Nabire Baru.
- > Analysis of farmers and public perception
- Analysis of PT. Nabire Baru's impact (positive and negative) to the environment and socioeconomic conditions.

3.2.3. High Conservation Value (HCV) Assessment Methods

Location and Time

Activities on Identification and analysis of HCV were conducted in the areas of PT. Nabire Baru, Nabire Regency, Papua Province, and the name of the village studied was Sima, Wami and Wanggar Pantai Village. The period of field activities was approximately 10 days from 23 January 2011 to 1 February 2011. The team also conduct HCV re-verification due to the change of PT Nabire Baru total concession after obtaining a Land Use Title in the November 2014.

Materials and Tools

Materials used in the activities of identification and analysis of HCV existence in the areas of PT. Nabire Baru included among others: Map of the areas of PT. Nabire Baru; Landsat Image; Slope Class and Topography Maps; Forest Land Use Maps; Land System Maps and river network Maps as well as materials for field surveys (Alcohol 70%, used newspaper, label papers (to give the code/name of the local herbarium specimens), Field Guide Book (Birds of Papua - BirdLife, Mammals and Reptiles in Papua - LATIN), Questionnaires on Social and Culture and the field book). Tools used included GPS, compass (Brunton), 50 meters of plastic ropes (which was marked at 2, 5, 10 and 20 meters), meter (diameter), camera, binoculars, computers, and stationery (busur, rulers, pencils, and pens).

Framework of Study

There are 2 (two) factors determining the success in the implementation of the study of High Conservation Value (HCV), namely: (1) the availability of reasonably sufficient and up to date data both secondary and primary; and (2) stages of precise and systematic activities. The availability of these data and information were determined by the existence of field survey activities conducted systematically, adequately and well planned. In order to conduct a field survey plan as expected a review on the current documents/reports and maps and initial identification of HCV had to be carried out. Stages of precise and systematic activities to enhance success in the identification and analysis of the existence of HCV included field surveys, data processing, analysis and synthesis of data, identification of HCV, analysis of HCV existence, and mapping.

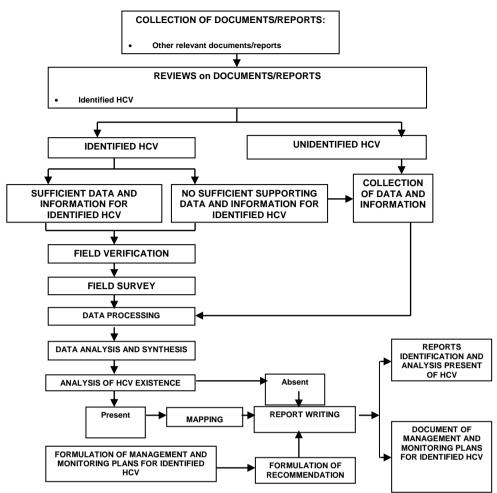


Figure 7. HCV assessment framework approach

3.3. Stakeholder Consultation

EIA Public Consultation

Public Consultation for PT Nabire Baru EIA was held at Kampung Sima, Yaur District, Nabire Regency on 4th April 2013. This public consultation was attended by Nabire Regency Secretary, Head of Nabire Environmental Agency, Head of Nabire Baru House of Representatives, Yaur District Secretary, Head of Nabire Agraria Agency, Chieftain of Sarakwari, Chieftain of Great Yerisiam, Chieftain of Koroba, Chieftain of Waoha, Chieftain of Akaba, Chieftain of Wate, Lembaga Masyarakat Adat of Nabire, Head of Nabire Natural Resources Management and Environmental Agency.

HCV and SIA Public Consultation

Public Consultation for PT Nabire Baru's HCV Assessment was held at Kampung Sima, Yaur District, Nabire Regency on 22nd April 2014. This public consultation was attended by Secretary of Nabire Regency, Environmental Agency of Nabire, People Representatives Council of Nabire, Secretary of Yaur District, Agraria Agency of Nabire, Yaur District and Sima Village Society, Company Representative, Police of Yaur District, IPB Consultant, Chieftain, Cooperative, Pers Media, EIA consultant, Industrial and Trading and Cooperative Agency of Nabire.

3.4. List of Legal, Regulartory and other guidance referenced for the assessment

The following table shows list of legal, regulatory, and other guidance reference that used in the assessment

Table 6. List of Legal, Regulatory and other guidance referenced for the assessment.

No.	Reference	Details
1	Status of vulnerability according to the world Conservation Union (IUCN) Red list	Vulnerability of plants and wildlife
2	Status in terms of trade of world's wild fauna and flora (CITES)	Rule on trade (usage) of plants and wildlife
3	HCV Toolkit	Guidance on High Conservation Value Area Identification in Indonesia version 2 (2008)
4	UU No. 32 thn 2009	Protection and Management of the Environment (Perlindungan dan Pengelolaan Lingkungan Hidup)
5	UU No. 41 tahun 1999	Forestry
6	UU No. 5 Tahun 1990	Nature Resource andTheir Ecosystem Conservation
7	PP No. 7 Tahun 1999	Protected of plants and wildlife list.
8	PP No. 35 Tahun 1991	River
9	PP No. 68 year 1998	Nature reserve management
10	Presidential Decree No. 32 th 1990	Management of Protected Area

4a. Summary Finding of Social Impact Assessment (SEIA)

Social-economic and Culture of Local Community

Wami Village

Kampung Wami, Yaur district is one of transmigration village in Nabire Regency. Based on document of Nabire in Figures (Central Bureau of Statistics, 2011), number of residents population in Kampung Wami is 328 people, consist of: 187 men and 141 women with the sex ratio is 132,62.

Kampung Wami is transmigration village that consists of multi ethnic groups. Composition of ethnic groups in Kampung Wami is very diverse, most of the people comes from Javanese and Sundanese, and small population coming from Manado, Bugis, and Makassar. Transmigration people in Kampung Wami is not only comes from outside of Papua, but it also coming from local transmigration from Papua. Most of local transmigration comes from Dani Tribes, from Nabire, Timika, and Mimika.

Community of kampung Wami embraced Islam, Christian, and Catholic. Places of worship are available consisting of a mosque and a church. Graduation rate of village community in Kampung Wami is Elementary School, this is because the facilities are available only up to elementary school.

Sima Village

Kampung Sima, Yaur district located in the surrounding watershed of River Sima, with residential central located on the border of Coast Sima. Based on document of Nabire in Figures, number of residents population in Kampung Sima is 287 people, consist of 152 men and 135 women, with sex ratio about 112,59.

Indegenous ethnic group in Kampung Sima is Yerisiam Tribe, consisting of sub-ethnic: Sarakwari, Akaba, Koroba, and Waoha. While the clan (*marga*) who stay in Kampung Sima consists of: sub-ethnic Waoha (i.e. Monei, Inggeruhi, Urio, and Hanebora); sub-ethnic Koroba (i.e. Rumirawi, Koteng, Wayoi, Raiwora, Kambo, Marariampe, Maniba); sub-ethnic Akaba (i.e. Yarawobi, Maniburi, Yonewi,

Kenawi, Numberi, Waropen, Uro, Henawi, Berotabui); sub-ethnic Sarakwari (i.e. Akobar, Ramar, Waisamong, Wayawiyuta, Kowoi, Romawi).

Most of the people of Kampung Sima embraced Christian (as majority) and only small population is Catholic. Worship place that available in this village is two church of Christian.

Educational Level of Sima village community is Elementary School; this is because the facilities are available only up to elementary school. To continue their schooling into a higher level, such as SMP and SMA, they have to travel very far through the waterways by longboat to the city of Nabire. So that the children who will to continue their school, choose to live in the city of Nabire.

Wanggar Pantai Village

Based on the data in Figures Yaro District in 2011, Wanggar Pantai populations is 421 people, consist of 219 male and 202 of females, and then sex ratio 108,42. Indegenous ethnic group in Kampung Wanggar pantai isWate Tribe, There are also other tribes such as : Worofin Tribe, Arfak, Waropen, Jawa, dan Biak. Located in the village of Marga Wanggar Pantai them: Monei, Kaiwai, Hao, Wa'i, Nanaur, Raiki, Kayowae. The majority of the Wanggar Pantai villages Protestant and only a few head of Catholic and Muslim families. There are 4 Churces as worship place in this village.

Most of the villagers have a level of education Wanggar Pantai is Children School (private). This is due to educational facilities in the village only to Children School. Health facilities in the village Wanggar Pantai Coast Health Center is in the form helpers. While there are no health workers, during this service of health still done by health workers from the district health center Yaro.

Issue

Some of issues were raised up during social impact assessment of PT Nabire Baru. The following table shows some issues were raised up during social impact assessment of PT Nabire Baru.

Issue	Description	
Land Tenurial	• Identification and inventory of transmigrant land ownership	
	• The involvement of village officials and informal leaders in the process of land inventory and plantation plan	
	 Verification of customary land boundaries to avoiding land tenure conflict in the future 	
	• The scheme of logging activities by community which will be affected by currently IPK process	
	 Lack of compensation scheme knowledge of community 	
Environmental Issues	 Sedimentation from company activity will affect the river and it will be degrading the river water quality which is used by community Company activity which is likely to cause reiver 	
	flooding and affecting to the village	
Socio-Economic Issues	Lack of employment for local community	
	Low knowledge of agricultural technique for cultivating food crops and estate crops	
	 Low educational level of community 	
	Lack of public health facilities	
	Lack electricity facilities	

Table 7. Some issues were raised up during social impact assessment of PT Nabire Baru

Stakeholder Analysis

Each of stakeholders found at each level has different relevance to the problems that exist around the PT. Nabire Baru. In this study, it is identified PT Nabire Baru stakeholders can be classified into stakeholders closely associated with tenure issues, community development, environment and public health as well as stakeholders belonging to the NGOs and the media.

Based on the interest, then the stakeholders associated with PT. Nabire Baru can be classified into three groups, namely the direct primary stakeholders, ie stakeholders that benefit directly from the company, Primary indirect, ie stakeholders that receive indirect benefits from the company, and secondary.

Institution Level		Stakeholders
Internasional	1.	PBB
	2.	WWF
	3.	RSPO
	4.	Global Society
Nasional	5.	Government of Indonesia
Province	6.	Papua Provincial Government
Regency	7.	Head of Nabire Regency
	8.	People Representative Council of Nabire Regency
	9.	Planndin and Development Agency
	10.	Control Agency
	11.	Secretary of Nabire Regency
	12.	Regional Revenue Agency
	13.	Forestry and Plantation Agency
	14.	Farming and Agricultural Agency
	15.	Industrial and Trading and Cooperative Agency
	16.	Health Agency
	17.	Educational and Teaching Agency
	18.	Welfare and Family Planning Agency
	19.	Public Work Agency
	20.	Housing and Settlement Agency
	21.	Transportation Agency
	22.	Fisheries and Marine Agency
	23.	Labor and Civil Agency
	24.	Mining and Energy Agency
	25.	Tourism, Culture, Youth and Sports Agency
	26.	Community and Village Empowerment Agency
	27.	Attorney of Nabire
	28.	University
	29.	NGO
	30.	Pers
	31.	National Army
	32.	Customary Institution
District	33.	Head of Yaur District
	34.	Yaur District Police
	35.	Yaur District Military
	36.	Customary Institution of Yeresiam Tribe
Local	37.	Sima Village Official Government
	38.	BPD Sima Village
	39.	Yerisiam Tribe's Institution (sub tribe of Akaba, Koroba,
		Sarakwari and Waoha)
	40.	Service Provider
	41.	Company Internal

Table 8. List of Stakeholder in PT Nabire Baru

Impacts

The existence of PT. Nabire Baru will generate positive and negative impacts on the community in the surrounding villages. Positive impacts that may result include 1) better accessibility through the construction and improvement of land roads and bridges, 2) increased employment opportunities, 3) a growing village and 4) increased productivity of land belonging to community.

While the negative impacts will be in the forms of the reduction in the community hunting ground, shortages of timber and various types of non wood forest product, shortages of sago owned by the community, the reduced function of forests as watersheds such as flood control and storage of water reserves and river water tends to be muddy after a change of forests to plantations palm. In general, the impact analysis of PT. Nabire Baru are measured on the aspects of population, socio cultural, economic, environment and natural resource.

4b Summary Finding of High Conservation Value (HCV) Assessment

The HCVA assessment of PT Nabire Baru was conducted using a *High Conservation Value Toolkit* year 2008, published by The Konsorsium Revisi HCV Toolkit Indonesia, as a guidance to assess the presence of HCV area. Data collection was conducted in accordance with the relevant guidelines, documents, report and maps. There were primary data collection and secondary date collection. Secondary data collection includes: information gathering of the location, boundaries of the surrounding area, topography, social-economic and cultural conditions. Besides using the Indonesia HCV Toolkit, the assessment team referred to the relevant laws of Indonesia, IUCN, CITES and other relevant guidelines to ensure the assessment complys to the RSPO requirement. The identification local community land had been conducted with involving a chieftain of some tribe in around PT Nabire Baru concession.

The HCV assessment shows some data related to the physical (includes rainfall, topography, land cover, etc) and biological condition (includes rare, treathened, endangered species) of PT Nabire Baru. This data was used to determining the existence of High Conservation Value Area within PT Nabire Baru concession.

Based on Enarotali, Irian Jaya Geological Map Sheet (scale 1: 250.000, published on year 1990), the concession area of PT Nabire Baru consists of some geological formation. These geological formation includes Qa, TQbm, and TQle. The Qa formation is an alluvium formation which is typically made up of a variety of materials, including fine particles of silt and clay and larger particles of sand and gravel. Furthermore the TQbm formation is an earth mudstone formation which is composed by silt and sandy mudstone interspersed with marl, sandstone, silt and rocks, carbonate, usually a local thick lens of conglomerate and coquina layers. TQle formation is a limestone formation which is member of Legare composed by biokalkarenit, kalsidurit and mikrit with some of nest or guana. Based on RePPProt Land System Map, PT Nabire Baru's concession is composed by AMS (Aimas), ORI (Ori), PGO (Pandago) and MN (Tembuni). The detail of PT Nabire Baru's soil map shows on the following figure.

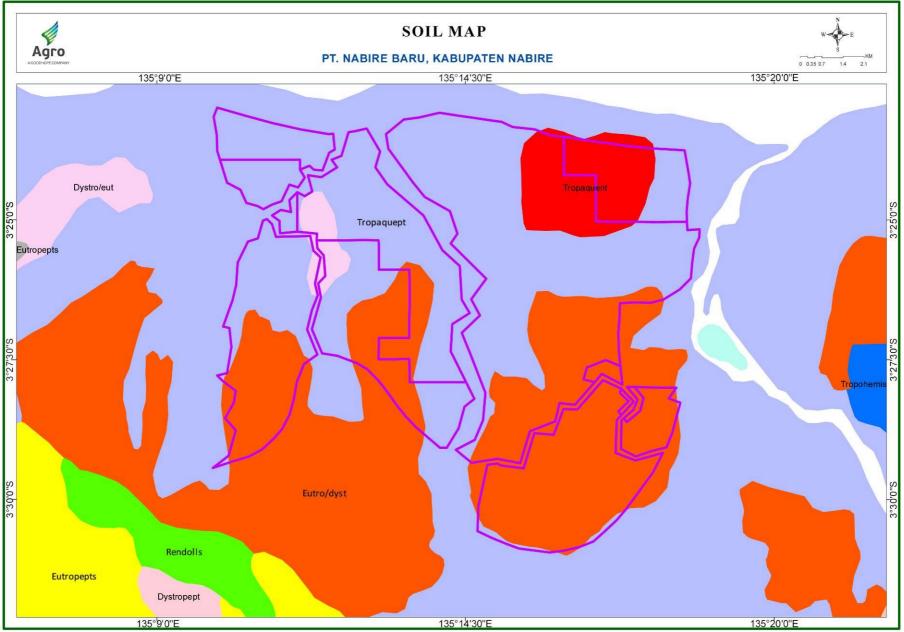


Figure 10. Soil Map of PT Nabire Baru Concession

The identified of HCV Area within PT Nabire Baru concession consists of 5 (seven) types of High Conservation Value namely, HCV 1.2, HCV 1.3, HCV 4.1, HCV 4.2 and HCV 5. The assessment also shows there is no primary forest and peat land in the plantation area of PT Nabire Baru.

Table 9. The result of Identified HCV Area within PT Nabire Baru Land Use Title
--

HCV1. Areas with Important Levels of Biodiversity - HCV1.1. Areas that Contain or Provide Biodiversity Support Functions to Protection or Conservation Areas - HCV1.2. Critically Endangered species present Ajare Riverside 2 Anak Wanggar-1 Riverside 1 Anak Wanggar-2 Riverside 1 Max Wanggar-1 Riverside 1 Anak Wanggar-2 Riverside 4 HIII -1 9 HIII -2 9 Nuhgojaje Hill 7 Nuhrei Hill 4 HCV1.3. Areas that Contain Habitat for Viable Population of Endangered, Resticted Range or Protected Species present Ajare Riverside Anak Wanggar-1 Riverside Anak Wanggar-1 Riverside Anak Wanggar-1 Riverside Anak Wanggar-1 Riverside Anak Wanggar-1 Riverside Anak Wanggar-1 Riverside Anak Wanggar-2 Riverside Manggar Riverside Anak Wanggar-1 Riverside Anak Wanggar-1 Riverside Anak Wanggar-1 Riverside Manggar Riverside Anak Wanggar-1 Riverside Muhogjaje Hill Nuhrei Hill HUV1.4. Areas that Contain Habitat of Temporary Use by Species or Congregations of Species Absent HCV2.1	Component of HCV	HCV Presence	HCVA	Size (Ha)
of BiodiversityAbsentHCV1.1. Areas that Contain or Provide Biodiversity Support Functions to Protection or Conservation AreasAbsentHCV1.2. Critically speciesEndangered presentpresentAigre Riverside2Anak Wanggar-1 Riverside1Anak Wanggar-2 Riverside1Anak Wanggar-2 Riverside1Anak Wanggar-2 Riverside4Hill -19Multipolity9HCV1.3. Areas that Contain Habitat for Viable Population of Endangered, Resticted Range or Protected SpeciespresentAlgare RiversideAnak Wanggar-1 RiversideAnak Wanggar-1 Riverside4Anak Wanggar-1 Riverside4Hill -19Muhgojaje Hill11Nuhrei Hill4Ajare Riverside4Anak Wanggar-1 Riverside4Anak Wanggar-1 Riverside4Anak Wanggar-2 Riverside4Hill -11Hill -21Nuhgojaje Hill1Nuhrei Nuhdugo Hill1Nuhrei Nuhdugo Hill1Nuhrei Nuhdugo Hill1Nuhrei Hill4HCV2.4. Areas that Contain Habitat of Temporary Use by Species or Congregations of SpeciesAbsentHCV2.1. Large Natural Landscape with Capacity to Maintain Natural Ecological Processes and Dynamics-HCV2.2. Areas that Contain Two or More Contiguous EcosystemsAbsent-	1. Areas with Important Levels	Tresence		
HCV1.1. Areas that Contain or Provide Biodiversity Support Functions to Protection or Conservation Areas - - HCV1.2. Critically Endangered species present Ajare Riverside 2 Anak Wanggar-1 Riverside 1 Anak Wanggar-1 Riverside 1 Anak Wanggar-2 Riverside 4 HIII -1 9 Nuhgojaje Hill 7 Nuhre Nuhdugo Hill 111 Nuhre Nuhdugo Hill 111 Nuhre Nuhdugo Hill 111 Nuhre Nuhdugo Hill 4 Anak Wanggar-2 Riverside 4 HIII -2 9 Nuhre Nuhdugo Hill 111 Nuhre Nuhdugo Hill 111 Nuhre Nuhdugo Hill 111 Nuhre Nuhdugo Hill 4 Anak Wanggar-2 Riverside 4 Anak Wanggar-1 Riverside 4 Anak Wanggar-2 Riverside 4 HIII -1 4 HIII -2 1 Nuhre Nuhdugo Hill 4 Nuhre Nuhdugo Hill 4 Nuhre Nuhdugo Hill 4 Nuhre Nuhdugo Hill 4 Nuhre Nuhdugo				
Functions to Protection or Conservation Areas Ajare Riverside 2 HCV1.2. Critically Endangered species present Ajare Riverside 1 Anak Womi Riverside 1 Anak Wanggar-1 Riverside 1 Anak Wanggar-2 Riverside 4 4 1 Multer Nuhdugo Hill 11 9 1 HUV1.3. Areas that Contain Habitat for Viable Population of Endangered, Resticted Range or Protected Species present Ajare Riverside 4 Anak Womi Riverside 4 Anak Womi Riverside 4 Hill -1 9 4 4 4 Hure Nuhdugo Hill 11 11 4 Nuhre Nuhdugo Hill 4 4 4 4 Multer Hill -1 4 4 4 4 Multer Hill 4 4 4 4 Multer Hill 4 4 4 4 Multer Hill 4 4 4 4 HCV1.3. Areas that Contain Habitat of Temporary Use by Species or Congregations of Species 4 5 - 1 HUV2.1. Large Natural Landscape with Capacity to Maintain Natural Ecologica		Absent	-	-
Conservation AreasAjare Riverside2HCV1.2. Critically Endangered speciespresentAjare Riverside2Anak Womi Riverside1Anak Wanggar-1 Riverside1Anak Wanggar-2 Riverside1Make Wanggar Riverside4Hill -19Wingojaje Hill7Nuhre Nuhdugo Hill11Nuhre Nuhdugo Hill11Nuhrei Hill4HCV1.3. Areas that Contain Habitat for Viable Population of Endangered, Resticted Range or Protected SpeciespresentAjare RiversideAnak Womi RiversideAnak Wanggar-1 Riverside4Mare Nuhdugo Hill4Hill -11Hill -21Nuhre Nuhdugo Hill1Nuhre Hill1HCV2.1. Large Natural Landscape with Capacity to Maintain Natural Ecological Processes and Dynamics-HCV2.2. Areas that Contain Two or More Contiguous EcosystemsAbsent-	vide Biodiversity Support			
HCV1.2. Critically Endangered species present Ajare Riverside 2 Anak Womi Riverside 1 Anak Wanggar-1 Riverside 1 Anak Wanggar-2 Riverside 1 Wanggar Riverside 4 Hill-1 9 Hill-2 9 Nuhgojaje Hill 11 Nuhre Nuhdugo Hill 11 Nuhgojaje Hill 4 Ajare Riverside 4 Anak Wanggar-1 Riverside 4 Anak Wanggar Riverside 4 Hill-2 Nuhgojaje Hill Nuhgojaje Hill 1 Hill-2 Nuhgojaje Hill Nuhrei Nuhdugo Hill 1 Nuhrei Hill 1 HUV1.4. Areas that Contain Habitat of Temporary Use by Species or Congregations of Species	nctions to Protection or			
speciesAnak Womi Riverside1Anak Wanggar-1 RiversideAnak Wanggar-2 Riverside1Anak Wanggar-2 Riverside1Wanggar Riverside4Hill-29Hill-29Nuhgojaje Hill7Nuhre Nuhdugo Hill11Nuhre Nuhdugo Hill11Nuhre Nuhdugo Hill11Nuhre Nuhdugo Hill11Nuhre Riverside4for Viable Population ofAnak Womi RiversideEndangered, Resticted RangeAnak Wanggar-1 Riversideor Protected SpeciesAnak Wanggar-2 RiversideWanggar RiversideHill -1Hill-2Nuhre Nuhdugo HillNuhre Nuhdugo HillNuhre Nuhdugo HillNuhre Nuhdugo HillNuhre Nuhdugo HillNuhre Nuhdugo HillNuhre HillHCV2.1. Large Natural Landscape with Capacity to Maintain Natural Ecological Processes and DynamicsAbsentHCV2.2. Areas that Contain Two or More Contiguous EcosystemsAbsent	nservation Areas			
Anak Wanggar-1 RiversideAnak Wanggar-2 Riverside1Wanggar Riverside4Hill -19Hill -29Nuhgojaje Hill7Nuhre Nuhdugo Hill11Nuhre Nuhdugo Hill11Nuhre Nuhdugo Hill11Nuhre Riverside4for Viable Population ofAjare RiversideEndangered, Resticted RangeAnak Wanggar-1 Riversideor Protected SpeciesAnak Wanggar-1 RiversideHIII -11Hill -21Nuhre Nuhdugo Hill1Nuhre Nuhdugo Hill1HCV1.4. Areas that Contain Habitat of Temporary Use by Species or Congregations of SpeciesAbsentHCV2. Natural Landscape & with Capacity to Maintain Natural Ecological Processes and DynamicsAbsentHCV2.2. Areas that Contain Two or More Contiguous EcosystemsAbsent	V1.2. Critically Endangered	present	Ajare Riverside	23,99
Anak Wanggar-2 Riverside1Wanggar Riverside4Hill -19Hill -29Nuhgojaje Hill7Nuhre Nuhdugo Hill11Nuhre Nuhdugo Hill4Anak Wanggar-1 Riverside4Anak Wanggar-2 Riverside4Anak Wanggar-2 Riverside4Hill -11Hill -21Nuhgojaje Hill1Nuhre Nuhdugo Hill1Nuhre Nuhre Nuhre Nuhre Nuhre Nuhre1Nuhre Nuhre Nuhre Nuhre1Nuhr	species		Anak Womi Riverside	17,72
Wanggar Riverside4Hill -19Hill -29Nuhgojaje Hill7Nuhre Nuhdugo Hill11Nuhre Nuhdugo Hill4Ajare Riverside4Anak Womi Riverside4Anak Wanggar-1 Riverside4Anak Wanggar-2 Riverside4Muhgojaje Hill11Hill -111Hill -210Nuhre Nuhdugo Hill10Nuhre Nuhdugo Hill10Nuhre Nuhdugo Hill10Nuhre Nuhdugo Hill10Nuhrei Hill-HCV2. Natural Landscape & with Capacity to Maintain Natural Ecological Processes and Dynamics-HCV2.2. Areas that Contain Two or More Contiguous EcosystemsAbsent-			Anak Wanggar-1 Riverside	7,71
Hill -19Hill -29Nuhgojaje Hill7Nuhre Nuhdugo Hill11Nuhre Nuhdugo Hill11Nuhre Nuhdugo Hill11Nuhrei Hill4Ajare Riverside4for Viable Population of Endangered, Resticted Range or Protected SpeciesPresentAnak Womi Riverside4Anak Wanggar-1 Riverside4Manggar-2 Riverside4Manggar Riverside4Hill -11Hill -21Nuhgojaje Hill1Nuhrei Hill4Nuhrei Hill4Nuhrei Hill4Nuhrei Hill1HCV1.4. Areas that Contain Habitat of Temporary Use by Species or Congregations of SpeciesAbsentHCV2. Natural Landscape & with Capacity to Maintain Natural Ecological Processes and DynamicsAbsentHCV2.2. Areas that Contain Two or More Contiguous EcosystemsAbsent				16,56
Hill- 29Nuhgojaje Hill77Nuhre Nuhdugo Hill11Nuhre Nuhdugo Hill11Nuhre Nuhdugo Hill11Nuhrei Hill4Ajare Riverside4Anak Womi Riverside4Anak Womi Riverside4Anak Wanggar-1 Riverside4Anak Wanggar-2 Riverside4Muhgojaje Hill11Hill - 21Nuhgojaje Hill1Nuhre Nuhdugo Hill1Nuhre Hill-HCV2. Natural LandscapeAbsentHCV2.2. Areas that Contain Natural-Ecological Processes and Dynamics-HCV2.2. Areas that Contain Two or More Contiguous Ecosystems-			Wanggar Riverside	41,00
Nuhgojaje Hill7Nuhre Nuhdugo Hill11Nuhre Nuhdugo Hill11Nuhrei Hill4HCV1.3. Areas that Contain Habitat for Viable Population of Endangered, Resticted Range or Protected SpeciespresentAjare RiversideAnak Womi RiversideAnak Womi Riverside4Anak Wanggar-1 RiversideAnak Wanggar-2 RiversideMuhgojaje Hill11Hill -1Hill -1Hill -2Nuhgojaje HillNuhre Nuhdugo HillNuhre Nuhdugo HillNuhre Nuhdugo HillNuhrei HillHCV1.4. Areas that Contain Habitat of Temporary Use by Species or Congregations of SpeciesAbsentHCV2. Natural Landscape & DynamicsAbsentHCV2.1. Large Natural Landscape exological Processes and DynamicsAbsentHCV2.2. Areas that Contain Two or More Contiguous EcosystemsAbsent			Hill -1	92,01
Nuhre Nuhdugo Hill11Nuhre Nuhdugo Hill11Nuhrei Hill4HCV1.3. Areas that Contain Habitat for Viable Population of Endangered, Resticted Range or Protected SpeciespresentAjare RiversideAnak Womi RiversideAnak Wanggar-1 RiversideAnak Wanggar-2 RiversideMuhgojaje RiversideMuhgojaje HillHill -1Hill -1Hill -1Hill -1Hill -2Nuhgojaje HillNuhrei HillNuhre Nuhdugo HillNuhrei HillNuhrei HillHCV1.4. Areas that Contain Habitat of Temporary Use by Species or Congregations of SpeciesAbsent-HCV2. Natural Landscape & With Capacity to Maintain Natural Ecological Processes and DynamicsAbsent-HCV2.2. Areas that Contain Two or More Contiguous EcosystemsAbsent-			Hill- 2	93,01
Nuhrei Hill4HCV1.3. Areas that Contain Habitat for Viable Population of Endangered, Resticted Range or Protected SpeciespresentAjare RiversideAnak Womi RiversideAnak Womi RiversideAnak Wanggar-1 RiversideAnak Wanggar-2 RiversideMuhrei HillMuhrei HillHCV1.4. Areas that Contain Habitat of Temporary Use by Species or Congregations of SpeciesAbsent-HCV2. Natural Landscape & DynamicsAbsent-HCV2.1. Large Natural Landscape with Capacity to Maintain Natural Ecological Processes and DynamicsAbsent-HCV2.2. Areas that Contain Two or More Contiguous EcosystemsAbsent-			Nuhgojaje Hill	73,64
HCV1.3. Areas that Contain Habitat for Viable Population of Endangered, Resticted Range or Protected Species present Ajare Riverside Anak Womi Riverside Anak Wanggar-1 Riverside Anak Wanggar-2 Riverside Anak Wanggar-2 Riverside Anak Wanggar-2 Riverside Wanggar Riverside Hill -1 HIII -1 Hill -2 Nuhgojaje Hill Nuhrei Nuhdugo Hill Nuhrei Hill Nuhrei Hill HCV1.4. Areas that Contain Habitat of Temporary Use by Species or Congregations of Species Absent HCV2. Natural Landscape & bynamics Absent HCV2.1. Large Natural Landscape with Capacity to Maintain Natural Ecological Processes and Dynamics Absent HCV2.2. Areas that Contain Two or More Contiguous Ecosystems Absent -			Nuhre Nuhdugo Hill	118,98
forViablePopulationAnakAnak Womi RiversideEndangered, Resticted Range or Protected SpeciesAnak Wanggar-1 RiversideAnak Wanggar-2 RiversideWanggar RiversideHill -1Hill -1Hill -1Hill -2Nuhgojaje HillNuhgojaje HillNuhre Nuhdugo HillNuhrei HillHCV1.4. Areas that Contain Habitat of Temporary Use by Species or Congregations of SpeciesAbsent-HCV2. Natural Landscape with Capacity to Maintain Natural Ecological Processes and DynamicsAbsent-HCV2.2. Areas that Contain Two or More Contiguous EcosystemsAbsent-			Nuhrei Hill	48.74
Endangered, Resticted Range or Protected SpeciesAnak Wanggar-1 Riverside Anak Wanggar-2 RiversideAnak Wanggar-2 RiversideManggar RiversideWanggar RiversideHill -1Hill -1Hill -2Nuhgojaje HillNuhre Nuhdugo HillNuhre Nuhdugo HillNuhrei HillHCV1.4. Areas that Contain Habitat of Temporary Use by Species or Congregations of SpeciesAbsentHCV2. Natural Landscape & with Capacity to Maintain Natural Ecological Processes and DynamicsAbsentHCV2.2. Areas that Contain Two or More Contiguous EcosystemsAbsent	/1.3. Areas that Contain Habitat	present	Ajare Riverside	*)
or Protected Species Anak Wanggar-2 Riverside Wanggar Riverside Hill -1 Hill -2 Nuhgojaje Hill Nuhre Nuhdugo Hill Nuhrei Hill HCV1.4. Areas that Contain Habitat of Temporary Use by Species or Congregations of Species HCV2. Natural Landscape & Dynamics HCV2.1. Large Natural Landscape with Capacity to Maintain Natural Ecological Processes and Dynamics HCV2.2. Areas that Contain Two or More Contiguous Ecosystems			Anak Womi Riverside	*)
Wanggar Riverside Hill -1 Hill -2 Nuhgojaje Hill Nuhrei Hill HCV1.4. Areas that Contain Habitat of Temporary Use by Species or Congregations of Species HCV2. Natural Landscape & Dynamics HCV2.1. Large Natural Landscape with Capacity to Maintain Natural Ecological Processes and Dynamics HCV2.2. Areas that Contain Two or More Contiguous Ecosystems			Anak Wanggar-1 Riverside	*)
Hill -1 Hill -1 Hill -2 Nuhgojaje Hill Nuhre Nuhdugo Hill Nuhre Nuhdugo Hill Nuhrei Hill Nuhrei Hill HCV1.4. Areas that Contain Habitat of Temporary Use by Species or Congregations of Species - HCV2. Natural Landscape & Dynamics Absent - HCV2.1. Large Natural Landscape with Capacity to Maintain Natural Ecological Processes and Dynamics - HCV2.2. Areas that Contain Two or More Contiguous Ecosystems Absent -	or Protected Species			*)
Hill- 2Nuhgojaje HillNuhre Nuhdugo HillNuhre Nuhdugo HillNuhrei HillHCV1.4. Areas that Contain Habitat of Temporary Use by Species or Congregations of SpeciesHCV2. Natural Landscape & DynamicsHCV2.1. Large Natural Landscape with Capacity to Maintain Natural Ecological Processes and DynamicsHCV2.2. Areas that Contain Two or More Contiguous EcosystemsHCV2.1. Large Natural Landscape Absent </td <td></td> <td>Wanggar Riverside</td> <td>*)</td>			Wanggar Riverside	*)
Nuhgojaje HillNuhre Nuhdugo HillNuhre Nuhdugo HillNuhrei HillHCV1.4. Areas that Contain Habitat of Temporary Use by Species or Congregations of SpeciesAbsent-HCV2. Natural Landscape & DynamicsHCV2.1. Large Natural Landscape with Capacity to Maintain Natural Ecological Processes and DynamicsAbsentHCV2.2. Areas that Contain Two or More Contiguous EcosystemsAbsent			Hill -1	*)
Nuhre Nuhdugo Hill Nuhre Nuhdugo Hill Nuhrei Hill HCV1.4. Areas that Contain Habitat of Temporary Use by Species or Congregations of Species Absent HCV2. Natural Landscape & Dynamics - HCV2.1. Large Natural Landscape with Capacity to Maintain Natural Ecological Processes and Dynamics Absent HCV2.2. Areas that Contain Two or More Contiguous Ecosystems Absent			Hill- 2	*)
Nuhrei HillHCV1.4. Areas that Contain Habitat of Temporary Use by Species or Congregations of SpeciesAbsent-HCV2. Natural Landscape & DynamicsHCV2.1. Large Natural Landscape with Capacity to Maintain Natural Ecological Processes and DynamicsAbsent-HCV2.2. Areas that Contain Two or More Contiguous EcosystemsAbsent-				*)
HCV1.4. Areas that Contain Habitat of Temporary Use by Species or Congregations of SpeciesAbsent-HCV2. Natural Landscape & DynamicsHCV2.1. Large Natural Landscape with Capacity to Maintain Natural Ecological Processes and DynamicsAbsent-HCV2.2. Areas that Contain Two or More Contiguous EcosystemsAbsent-				*)
of Temporary Use by Species or Congregations of Species-HCV2. Natural Landscape & Dynamics-HCV2.1. Large Natural Landscape with Capacity to Maintain Natural Ecological Processes and DynamicsAbsentHCV2.2. Areas that Contain Two or More Contiguous EcosystemsAbsent			Nuhrei Hill	*)
Congregations of SpeciesHCV2. Natural Landscape & DynamicsHCV2.1. Large Natural Landscape with Capacity to Maintain Natural Ecological Processes and DynamicsHCV2.2. Areas that Contain Two or More Contiguous Ecosystems		Absent	-	-
HCV2. Natural Landscape &				
DynamicsAbsentHCV2.1. Large Natural Landscape with Capacity to Maintain Natural Ecological Processes and DynamicsAbsentHCV2.2. Areas that Contain Two or More Contiguous EcosystemsAbsent				
HCV2.1. Large Natural Landscape Absent - with Capacity to Maintain Natural Ecological Processes and Dynamics - HCV2.2. Areas that Contain Two or Absent - More Contiguous Ecosystems - -	-			
with Capacity to Maintain Natural Ecological Processes and DynamicsAbsentHCV2.2. Areas that Contain Two or More Contiguous EcosystemsAbsent				
Ecological Processes and DynamicsHCV2.2. Areas that Contain Two or More Contiguous EcosystemsAbsent		Absent	-	-
HCV2.2. Areas that Contain Two or Absent - More Contiguous Ecosystems				
More Contiguous Ecosystems		A la a sust		
		Absent	-	-
		Abaarat		
HCV2.3. Areas that Contains Absent -		Absent	-	-
Representative Population of Most	•			
Naturally Occurring Species HCV3. Rare or Endangered Absent		Abcont		
Ecosystem		ADSEIIL	-	-
HCV4. Environmental Services				
HCV4.1. Areas or Ecosystems Present Ajare Riverside		Present	Aiare Riverside	*)
Important for the Provision of Water Anak Womi Riverside				*)
and Prevention of Floods for Anak Wolfin Kiverside				*)
	Downstream Communities			*)
Wanggar Riverside				*)
HCV4.2. Areas Important for the Present Hill -1	/4.2 Areas Important for the	Present		*)

Component of HCV	HCV Presence	HCVA	Size (Ha)
Prevention of Erosion and		Hill- 2	*)
Sedimentation		Nuhgojaje Hill	*)
		Nuhre Nuhdugo Hill	*)
		Nuhrei Hill	*)
		Hill-3	96,13
		Hill-6	32,12
HCV4.3. Areas that Function as Natural Barriers to the Spread of Forest or Ground Fire	Absent	-	-
HCV5. Natural Areas Critical for Meeting the Basic Needs of Local People	Present	Sago Area	11.31
HCV6. Areas Critical for Maintaining the Cultural Identity of Local Communities	Absent	-	-
Total of HCV Area	672.93		
Land Use Title PT Nabire Baru	11.610,32		
Land Use Title of PT Nabire Baru	2.914,35		
Total Area	14.524,67		
Persentage of HCV Area (%)			4.63

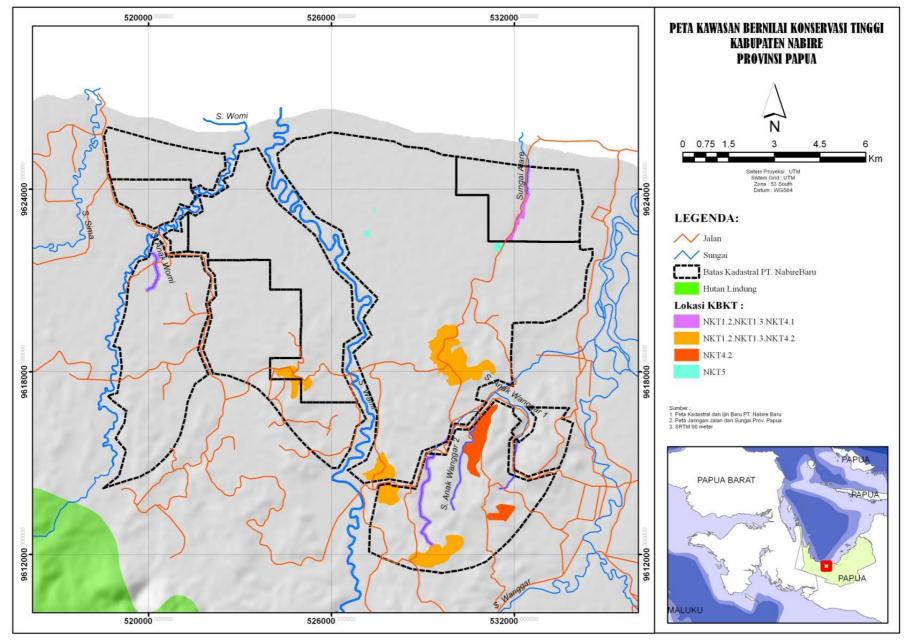


Figure 11. Identified HCV Area in PT Nabire Baru

Summary of Land Use Change Analysis (LUCA)

PT Nabire Baru had been identified it land cover change through a land use change analysis study. This study was conducted by HCV team from Faculty of Forestry Bogor, Bogor Agricultural University (IPB) and led by Dr. Nyoto Santoso, MS and M. Sayidina Ali S.Hut as a team member for GIS analysis. The study of The Land Use Change Analysis was conducted on September 2014 and covered all division of PT Nabire Baru. The Methods were used in the Land Use Change Analysis study of PT Nabire Baru includes the initial processing (pre-processing), visual interpretation of satellite imagery and interpretation of re-image of the results of field survey (see the following chart). The time period scope of PT Nabire Baru Land Use Change Analysis study is between November 2005-November 2007 and December 2007-December 2009, with a time of High Conservation Value Assessment as a cut-off date of end liability. Based on Land Use Change Analysis result, it concludes that PT Nabire has 0 (zero) Hectare liability.

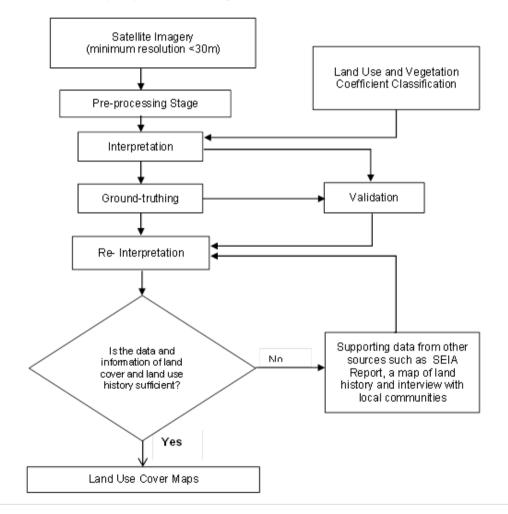


Figure 13. Flowchart of Land use change analysis methods of PT Nabire Baru

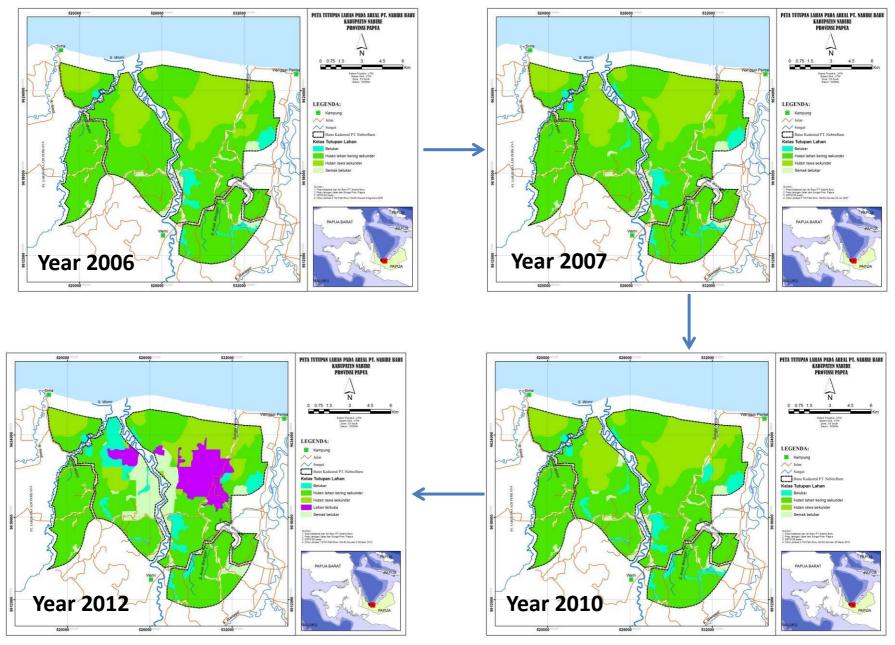


Fig 14. PT Nabire Baru Land Use Change Analysis

5. Internal Responsibility

Lead Assessor SEIA (AMDAL)

Drs. Azis Rahman

Ketua Tim

High Conservation Value (HCV) and Social Impact Assessment (SIA) Assessor

Formal sign-off by Assessor and Company H. Nyoto Santoso, MS Team Leader of HCV and SIA Assessment

Fakultas Kehutanan, Bogor Agriculture University (IPB - Bogor)

Statement of Acceptance of Responsibility for Assessment

The Assessment result of Social Environment Impact Assessment (SEIA) by PT Widya Cipta Buana Consultant and the HCV and SIA of PT. Nabire Baru by Fakultas Kehutanan, Bogor Agriculture University (IPB – Bogor) will be applied as part of guidelines in developing and managing PT. Nabire Baru

Moon

Wilton Simanjuntak RSPO Manager