RSPO

Summary Report of Planning and Management PT. Teguh Jayaprima Abadi Kutai Kartanegara District – East Kalimantan Province, Indonesia

1. Executive Summary

PT Teguh Jayaprima Abadi (PT TJA) is a company in Indonesia which has received an "Izin Lokasi" in 2006 and 2007 to use a land area of \pm 5,100 ha and \pm 13,550 ha for Inti and Plasma palm oil cultivation. PT TJA is a subsidiary of PT Evans Indonesia under the auspices of MP Evans Group PLC which is a registered member of the RSPO with membership number 1-0027-06-000-00.

PT TJA had conducted an Environmental and Social Impact Assessment carried out by Environmental Management and Monitoring Pty Ltd Australia led by Charlie Ross in April 2007.

PT TJA has conducted HCV Assessment carried out in June 2012 by Aksenta led by Pupung F Nurwatha. Pupung F Nurwatha is an RSPO-accredited HCV lead assessor. PT TJA had also engaged Aksenta to carry out Social and Environmental Impact Assessment in June 2012. Results from studies of these HCV and SEIA assessments which have been separately summarized were used to formulate this management plan.

PT TJA has also conducted an Environmental Impact Assessment (EIA) in 2009 and this document has been verified by the Government through SK Bupati Kutai Kartanegara No. No. KAKK/28/AMDAL/KELAPA SAWIT/2008, dated 24th September 2008 (<u>+</u> 5,100 ha) and No. KAKK/08/AMDAL/KELAPA SAWIT/2009 dated on 16th March 2009.

2. Reference Documents

a. SEIA and HCV assessment report

- SEIA Assessment Report: Social Impact Assessment Report PT TJA by Aksenta, August 2012.
- HCV Assessment Report: HCV Assessment Report PT TJA by Aksenta, August 2012.
- Land Permit PT TJA: SK Bupati Kukar No. 33/DPN.K/IL.31/VI-2006 dated June 27, 2006 and SK Bupati Kukar No. 69/DPN.K/IL.69/IX-2007 dated September 6 2007
- ➢ HCV Resources Network Toolkit, 2008.
- Regulation of the Government of Indonesia is concerned with conservation management and monitoring, Redlist IUCN, CITES and the Regulation No. 7 of 1999.
- Location map PT TJA.
- > AMDAL Document.
- > Map of planting program PT TJA.



b. List of legal documents and regularly permit

No	Kind of Permit/ Recommendation	Approved by	No. And Date	На
1.	Deed of Establishment	Notary Ni Putu Sri Sunardewi, SH, Approval of Human Rights and Justice	No. 4, date: 13 th September 2005 No. C-18001 HT.01.01TH.2006, dated 20 June 2006	
2.	Tax payer Notification Number	Tax Serve Office	02.504.353.0-058.000	
3	Permitted Area (Izin Lokasi)	Bupati Kutai Kartanegara	No. 33/DPN.K/IL.31/VI- 2006, dated 27 th June 2006	± 5,100 ha
		Bupati Kutai Kartanegara	No. 69/DPN.K/IL.69/IX- 2007 dated 6 th September 2007	<u>+</u> 13,550 ha
4.	ljin Usaha Perkebunan/IUP (Plantation Operational Permit	Bupati Kutai Kartanegara	No. 503/53/SK- DISBUN KUKAR /VIII/2007, dated 27 th July 2007	± 5,100 ha
		Bupati Kutai Kartanegara	no. 503/64/SK- DISBUN KUKAR/XII//2007, dated 04 th December 2007	<u>+</u> 13,550 ha
5.	Social Environment Impact Assessment (AMDAL)	Bupati Kutai Kartanegara	No. KAKK/28/AMDAL/ KELAPA SAWIT/2008, dated 24 th September 2008	± 5,100 ha
		Bupati Kutai Kartanegara	No. KAKK/08/AMDAL/ KELAPA SAWIT/2009 dated on 16 th March 2009	<u>+</u> 13,550 ha
6.	Analysis Area	Balai Pemantapan kawasan Hutan Wialayah VI	No. S.736/BPKH IV- 3/2011, dated 15 th August 2011	

RSPO

c. Location Map.

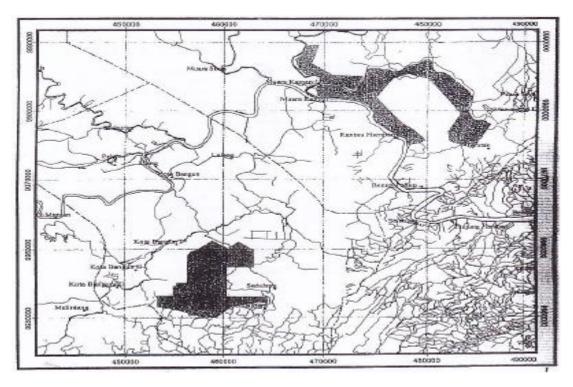


Picture 1. Location of PT teguh Jayaprima Abadi in East Kalimantan Province

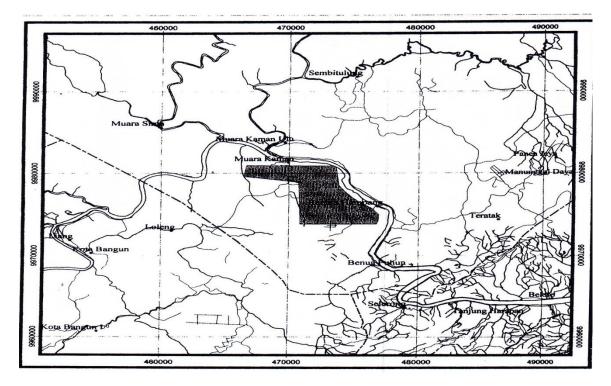


Picture 2. Location of PT. Teguh Jayaprima Abadi in Kutai Kartanegara District.

RSPO

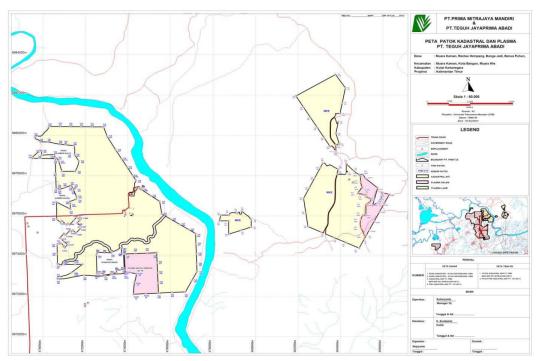


Picture 3. Land permit of PT. Teguh Jayaprima Abadi (IUP ± 13.500 ha)

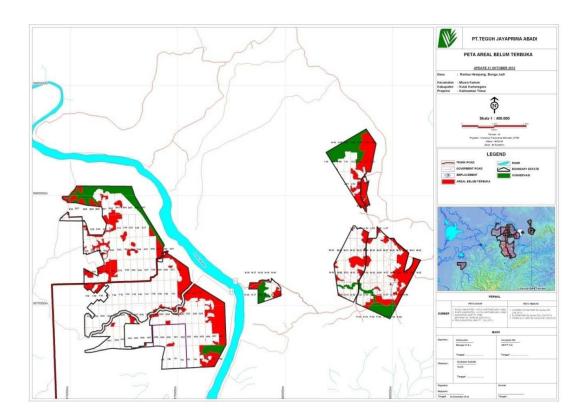


Picture 4. Land permit of PT. Teguh Jayaprima Abadi (IUP ± 5,100 ha)





Picture 5. Map of bounday PT. Teguh Jayaprima Abadi



Picture 6. Planting program PT. Teguh Jayaprima Abadi in proposed Kadastral HGU



d. Area and time-plan for new plantings

PT Teguh Jayaprima Abadi's development plan has incorporated the findings from SEIA (AMDAL), HCV Assessments and Social Impact Assessments by Aksenta as described above when implementing the operational plans. Management plans for HCV areas and management plans for handling social impacts have been drawn up.

The total area located in the Plantation Permit (Izin Usaha Perkebunan, IUP) of PT. Teguh Jayaprima Abadi is \pm 18,650 ha and proposed for kadastral area (HGU) is only \pm 4,788 ha The areas has been planted since 2007 is 2,527 ha (INTI: 2,301 ha and KKPA/Scheme Smallholders: 226 ha), proposed new planting areas is \pm 1,807 ha (\pm 1,605 ha INTI and \pm 201 ha KKPA/Scheme Smallholders). The HCV management plan has been developed for these areas (\pm 441 ha) and there is unplantable areas around \pm 11 ha. According the operational management of PT. Teguh Jayaprima Abadi land development will commence in year 2013.

PT. Teguh Jayaprima Abadi implemented a system smallholder with percentage (Estate (Inti): KKPA/Scheme Smallholder) at 80:20, which is estate and smallholder are managed entirely by the management partnership Estate PT Teguh Jayaprima Abadi.

Permit (Ha)	Proposed Kadastral (Ha)	Plant	Planted Todate (ha)		HCV Area (Ha)	Un plant able Area (Ha)		nce Area lanted (Ha	
		Inti	KKPA	Total			Inti	KKPA	Total
13,500	4,788	2,301	226	2,527	441	11	1,605	201	1,807

Summary of Development Plan as described below:



3. SEIA and HCV Management and Key Personal

a. Organisational information and contact persons.

Company Information and	Contact Person
Company name	PT Teguh Jayaprima Abadi
RSPO Membership No.	1-0027-06-000-00 (as part of MP Evans Group PLC)
Capital Status	Foreign Investment (Penanaman Modal Asing)
Type of Business	Oil Palm Plantation and Mill
Address :Regional Office	JI Kadrie Oening Ruko No 3 and 4, Kecamatan Samarinda Ulu, Samarinda, Kalimantan Timur, Indonesia
Head Office	Gedung Graha Aktiva Lt 10, Suite 1001, Jl. HR Rasuna Said Blox X-1 Kav. 03, Kuningan, Setiabudi, Jakarta Selatan (Telp: 62-21-52920338 Fax: 62-21- 52920339)
Contact Person	Mr. Veryaman Hia (Senior Manager PT TJA) Mr. Hamdianas (RSPO Manager Region Kaltim)
Person Involved in Planning	and Implementation
	Mr. Sivabalan Subbiah (Head of Operation Agronomy Kaltim)
Stakeholders Involved durin	g Implementation
	Agriculture and Forestry Department District of Kutai Kartanegara
	Department of Environment District of Kutai Kartanegara
	District and Village Administration Heads (Camat, Kepala Desa, ketua BPD/LPM)
	Cooperatives (KKPA) management representatives and members
	Heads of local village norms and customs Company employees and contractors.

b. Personnel involved in planning and implementation.

The implementation of the HCV and SIA management & monitoring plans in the field will be implemented by experienced personnel who possessed a high level of dedication of knowledge and special technical skills. RSPO Team with the assistance of Pemitra/Scheme Manager and Document & Legal Department stationed at the location, will provide support in these activities. The Estate Manager is directly responsible on the implementation of the plans of management and monitoring. In addition, the Senior Estate Manager is



accountable in fulfilling of the requirements for the plan and as well as responsible in analyzing the input results from the monitoring plans. Head of Operation Agronomy and President Director is accountable and responsible to ensure that the Overall Development Plan including the management of HCV and SEIA is implemented according to the time plan and budget.

c. Stakeholders to be involved

The Stakeholders' Consultation was held on 22th June 2012 in PT. TJA's office to provide opportunities for communication and sharing the informations/opinion/ suggestions.

This is also part of the process of free, prior and informed consent procedures to ensure that there is a balance in the social and environmental harmony in the development of the oil palm planting project between PT. Teguh Jayaprima Abadi and the stakeholders.

4. Summary of Management and Mitigation Plan

No	Description	Management Objective	Action Plan	PIC	Target
1	Land acquisition by Company	To ensure that the land acquisition process is in accordance with the principles of FPIC	Resocialization of SOPs on Land acquisition	Manager D&L	January 2013
2	KKPA Cooperatives	Fostering integrity and accountability in the KKPA Cooperatives	 Conduct education and training to Management representatives and members of Cooperatives Assisting and guiding Cooperative management representatives in making transparent and credible financial statements. Continuously supervising Cooperatives to conduct Annual General Meetings of members as scheduled and required by law. Engaging with the Department of Cooperatives to supervise the AGMs and monitoring the Cooperatives activities and the relevant reports 	Pemitra Pemitra Pemitra	2013 Continu al Continu al

a. Summary of Management and Mitigation Plan (SEIA)



			needed to be submitted to the various Authorities		
3	CSR Programs	Prepare CSR programs according to the needs of the surrounding communities within the financial capabilities of the Company	Conduct consultations with local government and community leaders on the needs of the villages.	Estate Manager	2013
4	Internal issues	 Develop programs to improve Occupational Health and Safety (OSH) 	 Develop understanding and cooperation with the nearest Health Care Clinics Budgeting and planning for the construction of 		2012 2013
		 for employees Develop programs to improve the welfare of employees 	 clinics in the estates Provide and improve creche Improve transportation facilities for schoolchildren 		2012 2012

b. Summary of Management and Mitigation Plan (HCV)

N	o. HCV A	rea Ha	a	HCV Criteria	Management Program	Target
1	RHE B A-39-4		 	HCV1.2, HCV 1.3, HCV 4.1, HCV 4.2 and HCV 4.3	Purpose: To Protection of biodiversity/ conservation area. Objective: To protect and maintain the buffers around the streams Program: Management and monitoring action of HCV Area	
					 Method: Delineation of HCV areas on site according to results of HCV identification Conducting patrolling and monitoring of the conservation areas Socialization to staff, employees and the public on the presence of HCV and inform what actions are permitted and prohibited in the conservation areas 	2012 2012 and continual 2012
					 Construction and improvement of signboards and notice boards/ warning signage around the HCV areas Improving the quality of the habitat in the conservation areas through enrichment by planting appropriate forest plants. 	2013 2012 and continual
					• Ensure that conservation areas identified are	Continual



				not mistokenly alcored for planting	
				not mistakenly cleared for planting	Continual
				 Conduct fire patrols during dry seasons 	Continual
				PIC:	-
2.	RHE Blok	75.00	HCV1.3,	RSPO dept/ Estate Manager/ Security	
Ζ.	-	75.00	HCV1.3, HCV3	Purpose:	
	B43-45, C			To protection of biodiversity / conservation	
	48-49,D		and	area	
	50-51		HCV4.1,	Objective:	
			4.2, 4.3	To protect and maintain the buffers	
				around the streams that act as flood mitigation	
				and natural firebreaks	
				Program:	
				Management and monitoring	
				action of HCV Area	
				Method:	
				Delineation of HCV areas on site according	2012
				to results of HCV identification.	
				Conducting patrolling and monitoring of the	2012 and
				conservation areas	continual
				 Socialization to staff, employees and the 	
				public on the presence of HCV and inform	2012
				what actions are permitted and prohibited	
				in the conservation areas	
				 Construction and improvement of 	2013
				signboards and notice boards/ warning	
				signage around the HCV areas.	
				Conduct fire patrols during dry seasons	continual
				Decrease the possibility of soil erosion by	continual
				planting Vetiver grass on the slopes around	
				this area	
				PIC:	
				RSPO dept/ Estate Manager/ Security	
3	RHE Blok	34.44	HCV 1.4	Purpose:	
	155-58			To Protection of biodiversity / conservation	
				area	
				Objective:	
				To Maintain the habitat act as habitat for	
				temporary species	
				Program:	
				Management and monitoring action of HCV	
				Area	
				Method:	
				 Delineation of HCV areas on site according 	2012
				to results of HCV identification	
				Conducting patrolling and monitoring of the	2012 and
				conservation area.	continual
				 Socialization to staff, employees and the 	
				public on the presence of HCV and inform	2012
				what actions are permitted and prohibited in	
				the conservation areas.	
				 Construction and improvement of signboards 	2013
				and notice boards/ warning signage around	
				the HCV areas.	
				 Conduct fire patrols during dry seasons. 	continual
					2013
				 Improving the quality of the habitat in the conservation areas through enrichment by 	
				planting appropriate forest plants.	



				PIC:	
				RSPO dept/ Estate Manager/ Security	
4	MKE Blok I 50-55	118.60	HCV 3, HCV 4.1 and HCV	Purpose: To maintain habitat act flood control and natural firebreaks	
			4.3	Objective : To Maintain the habitat act as habitat for temporary species	
				Program: Management and monitoring action of HCV Area	
				Method:	
				• Delineation of HCV areas on site according to results of HCV identification	2012
				 Conducting patrolling and monitoring of the conservation areas Socialization to staff, employees and the public on the presence of HCV and inform what actions are parmitted and prohibited 	2012 and continual 2012
				 what actions are permitted and prohibited in the conservation areas Construction and improvement of signboards and notice boards/ warning signage around the HCV areas 	2013
				 Conduct fire patrols during dry seasons Improving the quality of the habitat in the conservation areas through enrichment by 	Continual 2013
				 planting appropriate forest plants. Decrease the possibility of soil erosion by planting Vetiver grass on the slopes around this area 	Continual
				PIC: RSPO dept/ Estate Manager/ Security	
5	MKE Blok O 50-55	28.90	HCV 4.1 and HCV 4.2	Purpose: To Protection of biodiversity / conservation area	
				Objective : To maintain the function as flood control and erosion and sedimentation control and water source	
				Program: Management and monitoring action of HCV	
				area Method:	
				 Delineation of HCV areas on site according to results of HCV identification 	2012
				Conducting patrolling and monitoring of the conservation areas	2012 and continual
				 Socialization to staff, employees and the public on the presence of HCV and inform what actions are permitted and prohibited in the conservation areas 	2012
				Construction and improvement of signboards and notice boards/ warning signage around the HCV areas	2013
				• Improving the quality of the habitat in the conservation areas through enrichment by planting appropriate forest plants.	2012
				Prepare boundary signage of riparian	



					1
				reserve (50 m) on both sides of the Paseban River.	2012
				 Prepare warning signage prohibiting chemical spraying activities in this area Decrease the possibility of soil erosion by 	2013
				planting Vetiver grass on the slopes around this area	Continual
				PIC: RSPO dept/ Estate Manager/ Security	
6	MKE Blok P 54-58	55.80	HCV 1.3 and HCV 4.1	Purpose: To Protection of biodiversity / conservation area	
				Objective : To Maintain the function of area as a habitat for the spesies with limited distribution and as water resources	
				Program: Management and monitoring action of HCV Area	
				 Method: Delineation of HCV areas on site according to results of HCV identification 	2012
				 Conducting patrolling and monitoring of the conservation areas 	2012 and continual
				• Socialization to staff, employees and the public on the presence of HCV and inform what actions are permitted and prohibited in the concernation energy.	2012
				 the conservation areas Construction and improvement of signboards and notice boards/ warning signage around the HCV areas 	2013
				 Improving the quality of the habitat in the conservation areas through enrichment by planting appropriate forest plant 	2012
				• Prepare boundary signage of riparian reserve (50 m) on both sides of the Paseban	2012
				 River. Prepare warning signage prohibiting chemical spraying activities in this area 	2013
				 Decrease the possibility of soil erosion by planting Vetiver grass on the slopes around this area PIC: 	Continual
				RSPO dept/ Estate Manager/ Security	
7	MKE Blok N 39	0.20	HCV. 4.1	Purpose: To Protection of biodiversity / conservation	
				area Objective: To Maintain the function of area as the water resources	
				Program: Management and monitoring action of HCV Area	
				Method:	0040
				 Delineation of HCV areas on site according to results of HCV identification 	2012
				Conducting patrolling and monitoring of the conservation areas	2012 and continual



			-		
				 Socialization to staff, employees and the public on the presence of HCV and inform what actions are permitted and prohibited in 	2012
				 the conservation areas Construction and improvement of signboards and notice boards/ warning signage around the HCV areas 	2013
				 the HCV areas Improving the quality of the habitat in the conservation areas through enrichment by planting appropriate forest plants 	2013
				PIC:	
8	MKE Blok	0.20	HCV. 4.1	RSPO dept/ Estate Manager/ Security Purpose:	
	O 39			To Protection of biodiversity / conservation area	
				Objective:	
				To Maintain the function of area as the water resources	
				Program:	
				Management and monitoring action of HCV	
				Area Method:	
				 Delineation of HCV areas on site according to results of HCV identification 	2012
				Conducting patrolling and monitoring of the conservation areas	2012 and continual
				 Socialization to staff, employees and the public on the presence of HCV and inform what actions are permitted and prohibited in the conservation areas 	2012
				 Construction and improvement of signboards and notice boards/ warning signage around the HCV areas 	2013
				 Improving the quality of the habitat in the conservation areas through enrichment by planting appropriate forest plants 	2013
				PIC:	
		00.00		RSPO dept/ Estate Manager/ Security	
9	MKE Blok N/O 38, 39	33.23	HCV 4.1, 4.2, 4.3	Purpose : To Protection of biodiversity / conservation area	
				Objective:	
				To maintain the function as flood control and natural firebreaks	
				Program:	
				Management and monitoring action of HCV Area	
				Method:	
				 Delineation of HCV areas on site according to results of HCV identification 	2012
				Conducting patrolling and monitoring of the conservation areas	2012 and continual
				 Socialization to staff, employees and the public on the presence of HCV and inform what actions are permitted and prohibited in the concentration errors 	2012
				the conservation areasConstruction and improvement of signboards	
				and notice boards/ warning signage around	2013



		 the HCV areas Conduct fire patrols during dry seasons Improving the quality of the habitat in the conservation areas through enrichment by planting appropriate forest plants. 	Continual 2013
		PIC: RSPO dept/ Estate Manager/ Security	
Total	440.60		



5. Internal Responsibility

This Summary of Planning and Management has been approved by the management of PT Teguh Jayaprima Abadi.

Veryaman Hia Senior Manager

Sivabalan Subbiah Head of Operation Agronomy

had

K Chandra Sekaran President Director